

Fullerton College

United States Department of the Interior

National Park Service

National Register of Historic Places Registration Form

This form is for use in nominating or requesting determinations for individual properties and districts. See instructions in National Register Bulletin, How to Complete the National Register of Historic Places Registration Form. If any item does not apply to the property being documented, enter "N/A" for "not applicable." For functions, architectural classification, materials, and areas of significance, enter only categories and subcategories from the instructions.

Fullerton College Historic District Name of Property	Orange County, CA County and State
4. National Park Service Certification	
I hereby certify that this property is:	
entered in the National Register	
determined eligible for the National Register	r
determined not eligible for the National Reg	ister
removed from the National Register	
other (explain:)	
Signature of the Keeper	Date of Action
5. Classification	
Ownership of Property	
(Check as many boxes as apply.) Private:	
Public – Local X	
Public – State	
Public – Federal	
Category of Property (Check only one box.)	
Building(s)	
District	
Site	
Structure	
Object	

llerton College Historic District		Orange County, CA County and State
me of Property		County and State
Number of Resources within Pr	onorty	
(Do not include previously listed		
Contributing	Noncontributing	
4	4	buildings
2		sites
	1	structures
		objects
6	5	Total
6. Function or Use Historic Functions (Enter categories from instruction _EDUCATION: college	s.)	
Current Functions		
(Enter categories from instruction EDUCATION: college	s.)	

Fullerton College Historic District Name of Property	Orange County, CA County and State
Name of Freperty	County and State
7. Description	
Architectural Classification	
(Enter categories from instructions.)	
LATE 19 TH AND EARLY 20 TH CENTURY REVIVALS: Hispar	no Moresque and Spanish
Colonial Revival	* * * * * * * * * * * * * * * * * * *
	
	

Materials: (enter categories from instructions.)

Principal exterior materials of the property: reinforced concrete, cast stone, terra cotta tile, ceramic tile

Foundation: concrete
Walls: reinforced concrete
Roof: terra cotta tile

Other: cast stone; ceramic tile; wrought iron; marble

Narrative Description

(Describe the historic and current physical appearance and condition of the property. Describe contributing and noncontributing resources if applicable. Begin with **a summary paragraph** that briefly describes the general characteristics of the property, such as its location, type, style, method of construction, setting, size, and significant features. Indicate whether the property has historic integrity.)

Summary Paragraph

Planned, laid out, and constructed using Public Works Administration (PWA), then Work Projects Administration (WPA) funding, from 1935 to 1942, the Fullerton College Historic District encompasses 7.84 acres of the college's original 14.54 acres purchased in 1934. Master landscape architect Ralph D. Cornell developed the formal college campus layout following Thomas Jefferson's University of Virginia plan, with the historic core of the campus consisting of rectangular-shaped classrooms and administrative buildings arranged in axial fashion around an inverse T-shaped central library. In keeping with the original plan, the historic district consists of formal multi-level buildings centered on a central greenspace, known as the Quad, which is intersected and connected by formally-arranged wide terracotta, concrete, and brick walkways. The three original buildings in the historic core of the campus, still the mostly used

Fullerton College Historic District

Orange County, CA
County and State

Name of Property

area of the college, were designed by resident architect Harry K. Vaughn in a Hispano Moresque architectural style, with the less visible buildings in the northern part of the campus completed in a more informal and serviceable Spanish Colonial Revival style by Vaughn and Paul O. Davis. The buildings were constructed by various Los Angeles and Orange County contractors who won government bids, with some of the construction laborers being Fullerton College students enrolled in the National Youth Administration (NYA) program. The original historic buildings feature many architectural elements produced by the college students at the adjacent Fullerton Union High School, then on the new college campus as polytechnic buildings were completed. Collectively, the original Hispano Moresque buildings are united by architectual elements, such as similar building materials, scale, proportion, and matching detailing (e.g., arched entrances, cupolas, iron grillwork, polychromatic Tunisian/Moorish tiles, etc.). The interiors, which consist primarily of lecture halls, classrooms, and administrative offices, include similiar Spanish/Moorish architectural elements. The collegiate buildings have been designated Signficant Properties by the city of Fullerton.

The historic district consists of two contributing sites – the Patio (1941) and Quad (1936) areas – and four contributing buildings: the Commerce/Business Education Building (1936); the Administration and Social Science Building (1938); the Technical Trades Building (1938); and a U-shaped building constructed in three phases that encompasses the Locker Room (1939), Student Union (1940), and The Hive (1941), a student eatery and hang-out. Constructed with federal Depression-era relief funds, the service tunnels, which run from the adjacent high school to the college, are a noncontributing structure. There are also four noncontributing newer buildings that surround the Quad – the Applied Arts/Humanities Building (1962); the Library and Learning Resource Center (2006), the Student Center (2008), and South Science Building (2011). The latter three building were added as part of a 2000 Campus Image Plan developed to unify the design and functions of the campus. Constructed using bond money under the direction of tBP/Architecture, a Newport Beach facilities planning and design firm, the new Hispano Moresque structures complement and harmonize with the original historic buildings. The district retains a high degree of historic integrity.

Narrative Description

Setting/Location/Parking

Fullerton College is located at 321 East Chapman Avenue, the prominent northeast corner of Chapman Avenue and Lemon Street (formerly Harvard Avenue), in the central core of the city laid out by town founders George Henry Amerige (1855-1947) and Edward Russell Amerige (1857-1915) in 1887. Founded in 1913, Fullerton College was originally part of the now adjacent Fullerton Union High School, a half block away. School district officials selected the site because of its closeness to the high school, which allowed for the joint use of facilities until the new college campus could be completed. Like the high school, the college's central location in Fullerton along a major thoroughfare made it accessible to residents.

Fullerton College Historic District

Name of Property

Orange County, CA

County and State

Encompassing 7.84 acres of the original 14.54-acre site laid out in 1935, the Fullerton College Historic District is situated one short block east of Fullerton's historic downtown. Since the initial layout and construction of Fullerton College's first buildings from 1935 to 1942, commercial and instutional buildings have been added to the immediate area, but the community college was situated in what was an older residential neighborhood, and the campus is still surrounded by single-family homes, bungalow courts, and small apartment buildings constructed between 1895 and 1940. Over the decades, a number of apartment buildings were constructed adjacent to the campus to attract student renters, but aside from temporary housing set up for World War II veterans, Fullerton College has never had on-campus housing and remains a commuter college. When Fullerton College opened in 1913, its student body was composed entirely of Fullerton and nearby town residents, but the college now services students from around Orange County, California, and the United States, as well as a large contingent of international students.

The campus sits amongst an impressive collection of historic properties only a short walk away, a number of which are now on the National Register of Historic Places: the Fullerton Union High School Auditorium, formerly Plummer Auditorium (201 E. Chapman Avenue); John W. Hetebrink House (515 E. Chapman Avenue); the Alician Court Theatre Complex (500-512 N. Harbor Blvd.); the Masonic Temple (501 N. Harbor Blvd.); the Dewella Apartments (234-236 E. Wilshire Avenue); the Pomona Court and Apartments (314 and 320 Pomona Avenue); and Hillcrest Park (1300 N. Harbor Blvd.). Two historic preservation districts – College Park and Hillcrest Drive – are also within walking distance.

When the almost 15-acre college was laid out in 1935, it was bounded on the west by modest single-family homes along Lemon Street constructed between 1910 and 1930, and on the east by the John Hetebrink House (1914), surrounded by a 40-acre tomato ranch (Hetebrink was the tomato czar of Orange County). Following World War II, the campus expanded in all directions, eventually adding acreage on the other side of Chapman Avenue. The dwellings along Lemon Street were demolished in the early 1960s to make way for postwar college buildings, and the Hetebrink Family gradually sold off its agricultural acreage. The Mission Revival Heterbrink House, listed on the National Register of Historic Places in 1993, still sits next to the campus, now surrounded by college buildings and parking lots.

Parking is relegated to a multi-level parking structure along Lemon Street, completed in August 2006, and parking lots with visitor spaces on all sides of the campus. Six small lots have been reserved for faculty/staff parking only. Public parking is also provided by lots adjacent to the campus. When the campus was laid out, there was one small parking lot, but the college has never provided adequate parking for its growing student population (now 22,000), which spills out and parks in nearby residential neighborhoods. The campus has always been inviting, visible, and accessible. Foot access is excellent, permitting students, staff, and the public entrance into the campus from all directions. The main entrance remains off of Chapman Avenue, with six original concrete steps leading up into the Quad area with its surrounding main buildings. There are no gates and walls that block access, and anyone can walk into the campus from the street.

Fullerton College Historic District

Name of Property

Orange County, CA
County and State

General Plan/Layout

Planned, laid out, and constructed from 1935 to 1942, the Fullerton College Historic District comprises the historic core of the campus. The campus plan, featured in the November 1936 issue of *California Arts & Architecture*, was completed in 1934 by Master Landscape Architect Ralph D. Cornell. Inspired by Thomas Jefferson's formal plan for the University of Virginia, the general plan consisted of rectangular-shaped classrooms, and administrative and recreational buildings arranged in axial fashion around an inverse T-shaped central library [Figure 1].

In keeping with the original plan, formal multi-level buildings are positioned around a central quadrangle – know as the Quad – which is intersected and connected by formally-arranged wide terracotta, concrete, and brick walkways. All of the collegiate buildings face the Quad in a coherent and workable open space relationship that creates a pleasant campus setting.

The original plan anticipated later expanion of the campus and provided for the addition of other areas – a parking lot, athletic field, bus garage, an Industrial Arts/Shop building, and a working farm – on the north side of the campus. The original layout of the campus, when all work stopped in 1942 [Figure 2] because of the start of World War II, is still very much present, providing much of the same ambience.² The central core remains the most heavily used portion of the college, and the original classrooms and administrative offices are still used each semester by new and returning students, adding to the collegiate atmosphere.

Interior pedestian circulation of the historic core of the campus is provided by a series of formal interconnected walkways laid out in 1937/1938. The walkways lead to the entrances of each building and divide the well-maintained grassy Quad area in the center into rectangular sections. Campus security and maintenance workers also drive cars and small work vehicles along the wide original walkways. When the campus opened in 1936, students, many of whom were still attending classes held on the high school, used the sidewalk along East Chapman Avenue and the front entrance walkway, known as Tobacco Road or Smoke Alley, as the main entrance. The front entrance to the campus is still off East Chapman Avenue, with the long central walkway leading to a dramatic library building as intended in the 1934 master plan. When grass lawns and seating were added to the Quad and Patio area in front of the Student Union in the 1940s, use of these social areas increased, and they remain heavily used today. The campus buildings are named according to their use, but Fullerton College identifies all its buildings with three or four digit numbers.

Fullerton College Historic District Contributing Buildings and Sites

As originally intended, all of the historic buildings on the Fullerton College campus surrounding the central Quad area were designed in a Hispano Moresque architectural style by resident architect Harry K. Vaughn: the Commerce/Business Education (300) Building; the Administration and Social Science (100) Building; and the Technical Trades/Industries (600) Building. The less publicly visible buildings on the north portion of the campus, such as the

¹ Ralph D. Cornell and Harry K. Vaughn, "Fullerton District Junior College," *California Arts & Architecture* November 1936: 38. Cornell's drawings are on file in the Charles E. Young Research Library, Special Collections, at UCLA.

² Fullerton Junior College, Schedule of Classes Fall 1942 (Fullerton: Fullerton Junior College, 1942).

Fullerton College Historic District

Orange County, CA
County and State

Name of Property

Locker Room/Student Center/The Hive (840) Building and Industrial Arts/Shop Building (razed, 1958) were designed in a more informal and serviceable Spanish Colonial Revival architectural style. Vaughn designed the bulk of the campus buildings, but architect Paul O. Davis, who was then serving as campus architect for Fullerton Union High School, was assigned to design the Industrial Arts/Shop Building and The Hive in 1941. Federal regulations required that the building contracts go out for bid, and the buildings were constructed by different bid winners. All of the four extant contributing buildings were funded using Depression era relief funds first obtained from the Public Works Administration (PWA), then the Work Projects Administration

(WPA). The federal government paid about 45 percent of the cost of each building.

The three original buildings in the Quad area were described by reporters in the Fullerton College student newspaper, the *Weekly Torch*, as either "Monterey style" or "California Mexican". Vaughn often referred to the buildings as "Early California" – a style reminiscent of the "romantic, colorful period" of Southern California during its period of "Mexican control and administration".³ The solidly constructed educational buildings, however, have decidedly Moorish architectural elements – domed ceilings, voussoirs, crenellated and horseshoe arches, decorative tile – more fitting of a Hispano Moresque style. Vaughn's college buildings are dignified and elegant, provide a feeling of permanency, but also very eclectic, mixing and matching Spanish and Moorish elements to different effect on each building, making an overall striking visual impact. Collectively, the buildings, which are all painted off-white with contrasting Mexican-manufactured red tile roofs, add to the formal layout of the historic district.

From 1925 to 1934, Vaughn served as "construction architect" for the adjacent Fullerton High School Buildings designed in a Spanish Colonial Revival style by notable architect Carleton M. Winslow. To save money and provide hands-on experience, Vaughn used high school students to make wrought iron fixtures and terracotta and ceramic tiles in the high school's technical trades classes. When he was appointed resident architect of Fullerton College, Vaughn used the same strategy by utilizing college students to produce architectural elements for the new buildings. Initially, college students used the same high school facilities to produce wrought iron features employed in the new campus buildings, but when the Technical Trades Building was completed in 1938, all the student-produced architectural elements were made on the new campus. The college students also designed and produced interior furnishings – chairs, tables, desks, benches, cabinets, bulletin boards, orchestra stands, etc. – in the Monterey style to match the exterior architecture.

All of the New Deal-era buildings were erected in a Class A construction of reinforced concrete, designed against earthquakes and fires. When test pits were sunk to determine the character of the soil, it was found that to a depth of twenty feet or more the ground consisted of layers of silt, sand, and loam of very low bearing value, so poured piles were adopted for the foundation work. Vaughn wanted to construct a "fully-appointed, efficient modern school" but one that was also "reminiscent of the times when electricity and mechanical ventilation were not in Fullerton". As

³ Harry K. Vaughn, "Fullerton College: A School Plant Designed for Maximum Safety and Efficiency," *The Architect and Engineer* vol. 130, no. 2 (July 1937): 13.

Name of Property

Orange County, CA

County and State

a result, great effort was made to hide heating, air, and ventilation systems.⁴ Overall, the original historic buildings are in good condition. Starting with the Commerce/Business Education (300) Building, all the historic structures are set for restoration, although the Covid-19 pandemic, administrative staff turnovers, and funding issues have significantly slowed down the planned rehabilitation.

Commerce/Business Education (300) Building (1936): Contributing Building

Presently called the Business and Computer Information Building, the Commerce/Business Education Building was the first structure completed on the new Fullerton College campus in 1936. Constructed by John P. Strona, Sr. using PWA funding, the building, is situated on the west side of the historic central Quad of the campus [Figures 3-5]. It was designed to provide classrooms, private offices, and a working student bank, the only state bank at a college in the nation at the time [Figure 6].⁵ The two-story educational building, with a half basement, is rectangular in shape, 150-feet long and 70-feet in width. The exterior of the building is essentially unchanged from its original construction, with the only addition being a two-story structure for an elevator constructed on the north side of the building.

Designed in a Hispano Moresque style that combines Spanish Colonial Revival elements with striking Moorish features, the building is constructed with reinforced concrete walls, and the unfinished exterior walls of the building show the markings of the 6-inch by 6-foot tongue and groove lumber used for the concrete pour, creating a pleasing wall texture. The building has a gable roof with hand-made half-barrel tiles and recessed steel casement windows; copper gutters and downspouts are situated on its east and west sides. Decorative features include a centrally located eight-sided cupola at the roof's ridgeline, an arch-sheltered bell at its south end, and a modest roof overhang with decorative molding at the cornice on all four sides. The cupola is over 10 feet tall, with each of its eight sides decorated with a diamond-shaped mesh that covers metal vents and its dome tiled with eight floral patterns using hues of orange, yellow, and black.

East Elevation

The east side of the building facing the Quad has as its most prominent feature the main entrance located at the middle portion of the building's length. The portal façade, 18-feet in width, projects nine inches from the rest of the building. On the ground floor, cast stone moldings of elaborate trim and ornament surround and define the main entrance to the building: an impressive, scalloped archivolt over an entry of double wooden doors topped by a lunette window. The design of the portal façade continues on the second floor, featuring three recessed windows with iron grillwork defined by openings that exhibit a Moorish-arch design. Lastly, a decorative false pediment is featured at the top of this 18-foot-wide portal façade.

On either side of the decorative portal façade, the building has sets of openings for casement windows. Each opening has two stacked 3.5-foot by 4-foot steel casement windows, each with four lites. Along the first floor there are four sets of two openings along each wing of

⁴ Ibid.

⁵ "Fullerton College Bank Only One of Kind in U.S.," Fullerton Jr. College Weekly Torch February 12, 1937.

Fullerton College Historic District

Orange County, CA
County and State

Name of Property

the building. All casement windows are slightly recessed and have a tile sill. On the second floor, there are three sets of openings with casement windows along each wing, with one set consisting of a grouping of three openings. At each end of the building's east façade, positioned at the bottom of the second floor, there is a decorative opening for a set of stacked steel casement windows protected by iron grillwork. The opening has a shallow, elliptically arched concrete bracket at the bottom and is protected by a similar arched concrete top.

South Elevation

On the south side of the building, the ground floor entrance is partially covered with a walled enclosure that extends nine feet out from the building and supports the landing for the second floor's entry area. The rectangular-shaped opening has a cast stone mantle and is framed with 6-inch square ceramic tiles with yellow, mauve, and green coloring that display an ornamental curvilinear pattern. The double-wooden entry doors are topped with arched grillwork. The second story entrance is decorated with cast stone trim and ornament. Access to the second story is from a concrete stairway beginning at the southeast corner of the building; four-inch-high steps, finished with 1-foot-square terracotta tile, lead to the second-story landing and entryway consisting of double-wooden doors topped with a transom; a decorative four-sided pendant light enclosure of metal and glass construction hangs above entry. Extending above the ridge line of the gable roof is a six-foot high cast-in-place concrete arch that shelters a hanging bell.

North Elevation

The north side of the building was originally designed much like the south side, with a protected first-floor entry with double-wooden doors and metal hardware, a decorative portal façade, and a second-story entry decorated with cast stone molding and graced with a pendant light enclosure identical to that at the south facing entry. However, the stairway to the second story landing differs from that on the south side; the stairway is made of iron and a wrought-iron railing is positioned on the outer side of the stairway and the second-story landing. In addition, the north side now features a two-story structure housing an elevator that was built in the 1990s for accessibility for the handicapped. The structure, located west of the north entrance to the building, is designed with features – trimmed columns, tile work, gable roof – to complement but not copy the original architectural treatment of the Commerce/Business Education Building.

West Elevation

The west side of the building is nearly identical in layout to the east side. An entry is placed at mid-point of the building matching the one on the east side, but the decorative cast stone trim of a 12-foot-wide portal façade is quite different and less grand in design. The west façade has the same placement and size of steel casement windows as the east façade, but the building's west elevation lacks the second story ground floor opening of casement windows with its projecting decorative features at the north end of the façade

Interior

The original interior layout of the Commerce/Business Education Building featured a 9.5-foot-wide hallway, extending the entire length of the building in a north-south direction on

Fullerton College Historic District

Orange County, CA
County and State

Name of Property

both the first and second floors. In the 1960s, the northern half of the north-south hallway of the first floor was remodeled to provide a row of classrooms and lecture halls that run east to west. The building contains a small amount of office space, and two remodeled restrooms on the first floor, but students and faculty, who enter the building's double wood and glass doors from all four sides, generally move down long hallways which contain numbered classrooms on both sides of the floors. Entry into each classroom is through single or double wooden doors. To provide needed light, all of the classrooms running in the north-south direction have eight-foot-tall metal windows along the exterior walls. The top portion of the windows are fixed while the bottom portion are double casement windows.

Although the Commerce/Business Education Building was the first structure to have air-conditioning, added in the 1950s, the windows were designed to open and bring air out to the hallways. Aside from the additional instruction rooms added in the 1960s, the classrooms contain their original design features, including wainscoting, wrought iron heating/cooling grilles, plain stucco walls, and closets. The hallway into the building on the Quad side has a barreled ceiling, but the remaining ceilings are flat. Similar to all the Vaughn-designed classrooms, each instruction room initially had flush mount photoelectric ceiling lights. Some of those lights remain, but in some classrooms the high ceilings have been lowered with acoustical panels and new fluorescent ceiling lights added. The hallways are covered with linoleum flooring; some of the classrooms have new carpeting. Nearly all of the rooms have been rewired to accommodate computer technology.

The most significant feature of the interior is the first-floor curving staircase, with decorative wrought iron rails, at the central portion where the two hallways intersect. The stairs, covered with terracotta tiles, lead to the second floor and more classrooms. At this intersection a pendant wrought iron light is positioned to direct light toward a 3-foot by 2.5-foot inlay bas relief that is placed in the west wall above and adjacent to the staircase to the second floor. Not much is known about the Art Deco tile motif – which appears not to be part of the original design of the building – but it does depict the role of commerce as the honest exchange of goods from industry to society at-large.

The Commerce/Business Education Building is expected to be the first building to be restored. The restoration plan includes returning the interior to its original layout, with the classrooms and lecture rooms running east to west removed. Some of the original wrought iron hanging pendant lights have been removed for restoration and temporarily replaced with ceiling fluorescent lights. The lights are being restored by Old California Lighting in Orange, California.

Now the Administration Building, the Administration and Social Science Building was completed in early1938 using PWA funding by an unknown builder [Figures 7-8]. Initially, the building housed administrative offices, large classrooms, a study hall, a kitchen, and separate

Administration and Social Science (100) Building (1938): Contributing Building

men and women student lounges, also available for social events, including the first dances on the campus. It now houses the offices and conference rooms of campus administrators, as well as the Financial Aid Office. The largest of the four buildings designed by Harry K. Vaughn, it

Fullerton College Historic District

Name of Property

Orange County, CA

County and State

possesses the same Hispano Moresque architectural style of the Commerce/Business Education Building but with more decorative elements and grander features befitting the offices of the college president and other officials. Until a 1955/1956 renovation would alter the look of the main entrance, the stairway in front of the East Chapman Avenue side of the structure would be used as a spot for hundreds of photo-ops by faculty, staff, and students, especially on graduation days [Figure 9].

Like the Commerce/Business Education Building, the Administration and Social Science Building is two-stories in height but constructed with a full basement. It is also designed with the same board-formed, poured-in-place reinforced concrete walls, low-pitched gable roofs covered with half-barrel clay tiles, a decorative cornice on all sides, and similar fenestration featuring cast stone ornamentation and wrought iron work. The configuration of this building is T-shaped, with the north side of the 150-foot-long building facing the historic Quad of the college, and a 40-foot-wide wing at the west end extending 85 feet southward and 10 feet northward. At the ridge line of the gable roof, there is a four-sided, 10-foot-high tower element, highly decorated and topped with a tiled dome. A 15-lite fixed window is situated on each side of the tower, each flanked by cast-stone columns; the dome, above, is decorated with ceramic tile in shades of blue, yellow, and white; a six-sided, cast-stone finial caps the dome.

The bulk of the building is setback over 130 feet from East Chapman Avenue, and when it was constructed, the building's south-facing wall was the street-side view that the public had of the college. Later additions in the 1960s, positioned on its south side, partially obscure the building's original south-facing façade that features a series of large arched windows.

North Elevation

The building's north elevation is highlighted by an 18-foot-wide portal façade. Projecting out only four inches from the building's wall, various cast stone decorative elements define the main building entrance, going from ground level to the dentil cornice. Double metal doors topped by a transom (of later construction) are recessed behind a multi-arched opening. Directly above is a second floor opening that is defined with a circular balcony with iron railing; here, an enclosed area shelters two recessed wooden French doors.

On the east side of the 15-foot-wide portal façade, the ground level has three 4-foot by 7.5-foot openings with tiled sills; recessed within these openings are 5-foot-high steel casement windows, topped by two fixed-paned windows. The second floor features the same sized openings, but with 6-foot-high casement windows topped by two fixed paned windows; on either side of these openings there is cast stone trim work.

The same arrangement of window fenestration is found on the west side of the portal façade, but as the building extends further west, there is a stepped-up landing which leads to an enclosed 10-foot-wide stairway to the second floor. Terracotta tile covers the steps to the landing as well as the staircase. Positioned on either side of the stairway opening are gates composed of metal grill work.

Fullerton College Historic District

Name of Property

Orange County, CA

County and State

The building's north-facing wall extends west from the enclosed staircase where on the ground level there is a pair of metal doors with a fixed transom window. While this is an original entry point to the building, opposite a main entry on the south-facing side, the existing metal doors with the transom window are of later construction. On the second floor, an 8-lite steel casement window with cast stone trim work is positioned above the 1960s-era entry doors.

At the west end of the building, the 40-foot-wide west wing extends ten feet northward. Along its north-facing wall, an open staircase with iron railing rises to a second-floor landing. On this landing, a double wooden door each with two lites is recessed from the building wall. This end-gabled wall features a cornice with scalloped molding, and a highly decorated element rising above the ridgeline conceals the roof vent.

A 12-foot-wide walkway designed with patterned brick and concrete paving fronts much of the building's north side. A low-lying wall separates the walkway from landscaped areas to the north. The wall features 4-foot-high, 2-foot-square concrete pilasters with pointed tops, spaced 14 feet apart.

West Elevation

The west-facing two-story wall, 95-feet-long, possesses the same type of fenestration which is exhibited on the building's north elevation. The only door on the ground floor is at the north end, now partially hidden behind a 5-foot-high wall; the double wooden door is recessed from the concrete wall and is void of any trim or detail. The ground level has a series of openings for windows like those on the ground level on the north-facing wall: 4-foot by 7.5-foot openings with tiled sills which contain two stacked steel casement windows that are topped by two fixed-paned windows, deeply recessed. An original door opening at the south end has been filled-in with later construction.

The second-story windows also match those found on the north elevation: eight 4-foot by 7.5-foot openings, most of which have trim work on either side, containing steel casement windows topped with two fixed-pane windows. There are two openings at the southerly end of the wall that are void of the trim work. In the central portion of the wall, a gang of four openings with casement windows are positioned above a 3-foot-wide balcony decorated with four elliptical arches along its base and iron railing on the top.

A second-story walkway running east-west now connects the Administration Building with another two-story building of later construction further to the west. This 8-foot-wide walkway, built with two large arched openings at ground level, uses an original second story opening for casement windows as an entry to the Administration Building. At the top of the wall, a dentil cornice extends the full length, with a copper gutter positioned at its top.

East Elevation

The building's east-facing wall is 40 feet long. A staircase with steps finished with 1-foot-square terracotta tile rises from the north end and has a landing at mid-point. The outer side of the staircase has concrete walls with a cast stone top. An 8-foot-wide wooden double door

Fullerton College Historic District

Name of Property

Orange County, CA

County and State

at ground level has modest surround trim work; positioned above the door entry, the staircase landing is defined by a decorative cast stone railing. The staircase leads to a second-floor landing where a wooden double-entry door, 5 feet, 4 inches wide, is recessed behind a scalloped arched opening. At the top of this gable-ended wall is the scalloped cornice as well as a large decorative element at the ridge line, identical to that found on the north and south facing walls of the west wing of the building.

South Elevation

The south side of the building was designed to be the front; as such, it contains a number of decorative elements, but some of these are no longer visible due to additions in 1962. The west end of the south-facing building is the gable-end wall of the building's west wing. A second-story decorative balcony fronts wooden doors recessed from the smooth concrete wall. Like the wing's north facing wall (as well as the building's east facing wall) there is a scalloped cornice and a large decorative element positioned at the ridge line and rising above it.

An 18-foot-square tower element is situated at the corner of the building's two wings. Now completely hidden, the original main entry to the Administration and Social Science Building is situated on the ground floor of this element. (A 1960s semi-detached, one-story addition to the building hides the original entry, with an entry into this one-story addition placed directly in front of the tower element where the original entry was located.) The square tower's visible second-story walls feature a recessed double wooden French door. The tower rises at least eight feet above the second story, and each side is decorated with three arched openings with trim work. The tower's hip roof with half barrel clay tile is topped with a decorative sphere.

The long, east-west section of the building exhibits two types of openings for windows. The ground floor features a series of 4-foot by 7.5-foot openings with tile sills that have recessed casement windows, similar to those on the building's north-facing wall. The second story façade is designed with five, 6-foot-wide arched openings that contain recessed wood-framed, multi-paned fixed windows. Decorative cast stone molding runs below the second story windows.

In the building's original construction, a secondary door was situated directly below the middle second-story arched window (and the building's 6-foot-high roof-top tower), which is also opposite the main entry on the building's north side. This entry, void of decoration or trim work, appears to be utilitarian in nature. The one-story additions of 1955/56 completely hide this feature – if not destroyed it – along with the original casement windows in the south-facing wall toward the east end of the building.

Interior

The original layout of the building's interior was different from that of the Commerce/Business Education Building and the Technical Trades Buildings, designed to serve primarily as classroom space. The ground level has two, north-south hallways where the two main entries on the Quad side are located. From these hallways, there are openings

Fullerton College Historic District

Name of Property

Orange County, CA

County and State

on both sides that lead to open areas and enclosed spaces for offices or classrooms. The second floor, which is accessed either from the ten-foot-wide enclosed stairs near the west end of the building or the open staircase on the building's east side, is laid out with an east-west hallway along the building's south wall, with classrooms located on the north side. The east-west hallway's west end intersects with a north-south hallway that provides access to classrooms along the hallway's west side.

The Administration Building was originally designed as office space for campus officials with some classroom space, and that dual use remains. The second floor of the Administration Building contains faculty offices, classrooms, and lecture rooms that run east to west across the entire length of the building. The first floor contains classrooms but is used primarily for administrative offices and campus services. The first floor is currently divided into three sections, each used for different purposes, accessible from the Quad by separate sets of double doors.

On the west side, administrators and others enter through aluminum and glass double doors into the formal administrative offices and meetings rooms of the college president, vice presidents, and various directors. The entryway floor is lined with original 8-by-8-inch square tan, red, blue, and green Spanish-styled tiles. Offices and meeting rooms line the walls of the administrative suite, with cubicles positioned in the central area, which is covered by carpet.

On the east side there is a north-facing entry where staff and students go through double aluminum and glass doors, topped by a solid glass transom, which leads to the Financial Aid Office (Room 119), a large classroom, and offices that are part of the 1955/56 addition to the building. A long hallway, running north to south, leads to the Chapman Avenue entrance/exit doors, also made of aluminum and glass. Opposite the Financial Aid Office is an original water fountain inserted into a wall niche decorated with a scalloped arch. To the right of the water fountain are two flights of terracotta-lined stairs that lead down to the basement used to house mechanical equipment. A small single-wood door on the west side leads to the underground tunnel that runs under the campus buildings. Two flights of stairs lined with terracotta tiles lead to the second-floor classrooms.

In the center section, three flights of terracotta stairs lead to original wooden doors and the classrooms and faculty offices that line the second floor. Opposite the double doors is a matching set of doors, now locked, that lead to a balcony. Similar to the Commerce/Business Education Building, the Administration Building's classrooms contain tall metal casement windows that run along the exterior walls. When opened, the doors and classroom casement windows were designed to bring needed air into the classroom and office spaces. The casement windows on the second floor are plain, while the ones on the ground floor feature diamond-paned leaded glass.

The carpeted hallway on the second floor features a barrel ceiling, seven pendant wrought iron lamps, and five large arched windows (25 lites each) on the south side, partially covered by decorative wrought iron grilles, that look out to Chapman Avenue. Faculty offices feature

Fullerton College Historic Distric

Name of Property

Orange County, CA

County and State

built-in bookcases and the classrooms having the same detailing – wainscoting, closets, white stucco walls, etc. – that are present in other buildings. Acoustic paneling and fluorescent lights have been added to classroom ceilings.

Technical Trades (600) Building (1938): Contributing Building

Now the North Science Building, the Technical Trades Building was completed in late 1938, by an unknown builder using WPA funding [Figure 10]. The two-story polytechnic building originally housed a print shop, drafting room, welding room, ornamental iron shop, and machine shop on the first floor, and a lecture room and temporary library on the second. The building presented a special construction problem because foundations and floors had to be strong enough to withstand the weight and vibration of heavy machinery. The building is currently being used for offices and classrooms for mathematics and computer science courses.

The Technical Trades Building is nearly identical in size, configuration, and interior layout to the Commerce/Business Education Building, with similar, but not identical, features. It, too, is two stories in height with a half basement; is constructed of poured-in-place reinforced concrete walls and topped with a modest-pitched gable roof with half-barrel clay tiles; has a centrally located, eight-sided, cupola at the roof's ridgeline; features cornices with dentil molding with copper gutters and downspouts above on its west and east sides; and contains staircases with terracotta steps on both ends. The 10-foot-high cupola is richly decorated and detailed, with grill work recessed into a pair of openings that are designed on each of the eight sides of the structure; a simple entablature of cast stone is above, capped with a copper dome with ribbing.

The building's main entrance faces west and is centered in the 150-foot-long wall. Other entrances are found on the east, south, and north sides.

West Elevation

The central portal façade on the west facing wall is 18 feet in width and projects eight inches out from the main building wall. Like the Commerce/Business Education Building's main entrance, wooden doors (one fixed) with windows are recessed and are topped with a lunette window. A decorative arch encloses the recessed entry and a decorated pillar composed of cast stone moldings are positioned on either side of the arched opening. A running cast stone molding with brick top defines the top of the first story. On the second story, the portal façade features three, 10-light steel windows behind three arched openings separated with decorative grooved trim work. A stepped parapet extends above the roof cornice and features an elaborate cast stone molding at the center.

The fenestration on either side of the portal façade is designed very similar to the Commerce/Business Education Building: sets of two or three openings containing two stacked 3.5-foot by 4-foot steel casement windows, recessed in the openings with tile sills. At both the south and north ends of the west facing wall are openings for a door-high casement window, similar to those in the Commerce/Business Education Building. There is, however. a minor difference: while there is a decorative bracket positioned below a false, circular balcony, there is no projecting cover at the top of the opening.

Fullerton College Historic District

Name of Property

Orange County, CA
County and State

South Elevation

The south and north sides of the building both feature staircases to the second floor which are nearly identical to those of the Commerce/Business Education Building. The staircase on the south side leads to a second story landing with wrought iron railing that sits atop an enclosure that fronts the entry to the first floor. The recessed second story entry off the landing has double wood doors topped with a decorative lunette window. The enclosed entry on the ground floor leads to double wood doors with transom window. The south face of this enclosure is framed with 6-inch square ceramic tiles, very similar to that found on the Commerce Building's south side enclosure. In this instance, the tiles produce a repetitive zig-zag or diamond pattern using yellow, white, plum, and mint green hues.

North Elevation

The first-story entry on the building's north side is not enclosed like the south entry, and the staircase to the second floor has a wrought iron railing, which produces a more open appearance. The ground floor entry is slightly recessed with double wood doors with a transom window; the second-floor recessed entry features a single two-light wood door with fixed panels on either side, topped with a decorative lunette window. Like the Commerce/Business Education Building, there is a detached two-story structure that houses an elevator for handicapped accessibility to the second floor situated north of the building's entry. Added in the 1990s, this structure is void of decorative features, unlike the one constructed for the Commerce/Business Education Building. On the east end, a one-story brick-faced addition was constructed in the 1960s by the architectural firm Taylor and Connor.

East Elevation

The rear, east elevation of the building has the same design layout as the west side, but it is clearly more restrained in decorative features. The 26-foot-wide portal façade on the east elevation projects out four feet from the main building but is void of decorative molding. The ground level wooden entry doors are recessed in an 8-foot-wide opening. Directly above this opening is a concrete balcony with iron railing that fronts a recessed area with steel windows. Higher up is a set of three modest sized windows, with the central one recessed and smaller in size.

Fenestration in the walls on either side of the portal façade repeats the pattern of openings for stacked casement windows that is found on the building's west side. The second-story doorhigh casement window that is positioned at the ends of the west elevation is also found on the south end of the east elevation.

The north end of the building's east facing wall is no longer intact due to a later construction of a one-story addition, 26-feet long and extending out 18 feet from the original building wall. The addition, constructed with brick walls, is non-descript. The second story portion of the building is not altered from this one-story addition.

Fullerton College Historic District

Name of Property

Orange County, CA
County and State

Interior

The original interior layout of the building is nearly identical to that of the Commerce/Business Education Building, with intersecting 9.5-foot-wide hallways, and classrooms accessed off the north-side hallway on both the first and second floors. Like the Commerce/Business Education Building, the original ground floor north-south hallways have been modified to create offices and enlarged classrooms. The area where the hallways intersect is still intact, highlighted by arched plaster ceilings and raised arched walls. Two flights of stairs, which have had their terracotta tiles removed, lead to the second-floor classrooms. Students and faculty, who enter the building from all four sides, move down linoleum-covered hallways to numbered classrooms that are entered through single wooden doors. The ceiling of the hallway off the main west entrance is barreled, but the remaining ceilings are flat. A remodeled staff restroom is situated on the first floor; there are no public restrooms available in the building.

The Technical Trades Building is scheduled to be rehabilitated. Similar to the Commerce/Business Building, the wrought iron hanging pendant lights have been removed for restoration and replaced by fluorescent lights that run along the hallways. The one-story brick addition on the north side houses the offices of the staff and faculty union: the California School Employees Association, Chapter 167 and the United Faculty Association. The small addition, which has no windows, is accessed from the exterior through two metal and glass doors; metal grilles have been placed over the four lights at the top of the doors. A computer laboratory (Room 611) is located on the south side of the building.

Locker Room (1939), Student Union (1940), and The Hive (1941) (840) Building: Contributing Building

The Locker Room, Student Union Building, and The Hive, a student eatery, was the last constructed of the buildings on the new campus. Conceived as one building with a U-shaped configuration, it was constructed in three phases starting in 1939, and finishing in June 1941. Funding for the Locker Room and Student Union was provided by the PWA and WPA, the school district, and college students; the cost of constructing The Hive was split between the college students and the school district. Both the interior and exterior furnishings – cabinets, tables, chairs, desks, benches – along with light fixtures and ceramic tile were produced by the college students. Similar to now, an open-air patio area outside the building provided benches and tables for student, staff, and faculty use.

Designed by Harry K. Vaughn, the north section of the building was the first to be constructed in 1939. The building first served as a Locker Room, with student restrooms, but now serves as a lounge for college classified workers [Figure 11]. Dedicated April 19, 1940, the east wing was constructed by a local contractor and initially divided into three sections: the bookstore, called the Student Union; the student newspaper offices; and offices for the student body [Figure 12]. It now houses the campus Mail Room and Disability Support Services. Opened in June 1941, The Hive (the Fullerton College mascot is a Hornet) was designed by architect Paul O. Davis and built by Santa Ana contractor Oscar Thomas Moore [Figure 13]. The building served as a student recreation center, providing lunch food, a soda fountain, and candy counter. It later served as a cafeteria and small market, then was turned into the Stinger Café for use by night

	Fullerton	College	Historic	District
--	-----------	---------	----------	----------

Orange County, CA
County and State

Name of Property

students. Currently vacant, there are tentative plans to turn the space into a small snack/coffee shop, possibly a Starbucks.

All three sections of the building are one story, designed originally in a Spanish Colonial Revival style, but much more restrained in decorative features than the more visible classroom and administrative buildings that surround the Quad area. Each of the three sections have woodframed, smooth stucco walls, and low-pitched gable roofs covered with half-barrel clay tile with little or no overhang. Several boxed elements are located near or along the ridge line of the roofs, rising above it for venting. Over the years there have been several additions and minor alterations, some of which have obstructed or destroyed the original design of the building.

North Elevation

The north section of the building, approximately 185 feet long, is divided into three parts. The most easterly part of the north-facing wall is primarily untouched with its original features intact. This part has a smooth stucco wall; two wooden doors, one single and one double in kind; and four windows, each positioned high in the wall and now protected with metal grillwork. A totally enclosed pedestrian passageway is situated at the west end of this part, leading to the patio area on the south side of the building.

The central part of the building's north-facing wall extends outward 3.5 feet, with the wall in this portion three feet higher than the eastern and western parts of the north-facing wall. There is a 6-inch overhang for the gable roof. Four 3-feet by 6-feet fixed windows, each with nine lites, are positioned on the upper half of the smooth stucco wall.

Most of the westerly part of the building's north-facing wall cannot be seen. Set back eight feet from the central portion, this part of the building is now hidden from view with a 6-foothigh brick wall positioned in front of the original construction. A cloth awning also contributes to obscuring the original façade. An opening in the brick wall leads to a 12-footwide sheltered patio area in front of the building. The metal door and windows in this wall segment are of latter construction. The blank, smooth stucco wall at the west end of this part is actually the gable end of the west-facing section, which was constructed after the north-facing section.

West Elevation

The west-facing wall of the building features two types of fenestration. A row of four fixed windows, each 2-feet by 3-feet in size, with narrow wooden sills, are situated in the central section of the wall. In other parts of the west facing wall, there are three 3-feet by 5-feet openings where a fixed, 6-lite window rests over a 12-lite steel casement window. An entry wood door is protected by a small, covered porch. The north end of the building is now partially hidden with a 6-foot-high brick wall. The south-facing side of this wing of the building no longer has its original appearance. With later construction to this part of the building, the gable-end has a smooth stucco wall void of windows but has two metal doors, neither one original.

Fullerton College Historic District

Name of Property

Orange County, CA
County and State

East Elevation

The east-facing wall of the building – part of the second phase of this building's construction – is the most preserved of the building's exterior walls. This second phase section of the building is attached to the south side of the north-facing section of the building, so the north end of the east-facing wall is actually the end-gable of the north-facing building.

A stepped-up entry with double wood doors is situated at the south end, and there is a single wood door in the end-gable section at the north end. The end-gable wall also contains a fixed 8-lite steel window (with a 4-lite operable unit).

Three 5.3-foot by 7.5-foot steel-framed fixed windows, each with 25 lites (with a 6-lite operable unit), are spaced along the west-facing façade. The south-facing side of this section of the building features two large, fixed 16-lite windows with small wooden sills; also noticeable is a square-boxed tower element positioned at the ridge line of the gable roof.

South/Patio Elevations

The U-shaped building surrounds an interior patio area now used for casual outdoor dining. The facades of the building that face this patio area have original windows and doors similar to those on the exterior facing walls. A covered nine-foot-wide walkway extends around the building's east and north sections that face the patio. The canopy, extending out more than 10 feet from the building, is supported by 15-inch-square concrete columns. The original canopy no longer exists on the west side of the patio; instead, later construction has created new building area with curved walls extending into the western portion of the patio.

Interior

Originally used only by Fullerton College students, the 840 Building is now used for four distinct purposes.

Mail Room (841): The public space of the Mail Room consists primarily of hundreds of 1940s cast bronze mailboxes used by staff and faculty that line the walls of the square-shaped room. Each box is numbered and opens with a combination. Below the rows of individual box mailboxes are larger metal mailboxes for department mail. Positioned between the mailboxes are two student-built wooden tables. A public service counter is positioned next to the rear entrance, with space behind the counter used by Mail Room staff to sort and process packages, letters, and other materials, including campus publications. The floor is covered with linoleum, and the large room is lit by fluorescent lights.

Disability Support Services (842): A nondescript rectangular-shaped room, the DSS offices contain office space, lockers, and computer equipment, all designed to integrate students with disabilities into the mainstream college programs and services. The floor is covered with blue carpet, with lighting provided by fluorescent ceiling light fixtures.

Classified Staff Lounge (844): The former Locker Room, the north wing of the building, was converted into a nondescript classified staff lounge in the 2000s, with tables and chairs positioned around the rectangular-shaped room. Aside from a contemporary sink and

Fullerton College Historic District

Name of Property

Orange County, CA

County and State

counter positioned within a niche on the south wall, the room is devoid of any notable features. The floor is covered with light brown square-shaped stone tiles; the ceiling consists of acoustical panels punctuated by fluorescent lights. The walls are painted a stark white. Glass panels and double aluminum and glass doors were added to the back wall, providing close access to the staff/faculty parking lot behind the building.

Stinger's Café: The Stinger's Café, now closed and empty, located on the west side of the 840 Building, originally housed The Hive, a student eatery, and then later a cafeteria. The café counter section contains some original equipment, with the kitchen area behind used to store tables, chairs, and other equipment. Originally, students entered the eatery, placed their orders at a counter, then picked up their food at another, eating in the front area or moving to another area behind the kitchen. While the original counters and arrangement of The Hive are still present, nearly all of the original features were removed when Sodexo Food Services, Fullerton College's food provider, moved into the building in 2010. Sodexo continued to use the building as a cafeteria, then in 2013, remodeled the space to establish Stinger's Café, which would go through an extensive remodel in 2017, involving the moving doors and windows. At some point, the original furniture and chairs were removed, along with the decorative ceramic tiles created by college co-ed Betty Lou Redkin Nichols, a cartoonist for the student newspaper and later a notable ceramist.

Patio: Contributing Site

Originally, the Patio served as an outdoor extension of The Hive, the Student Union, and the Locker Room, providing additional eating, seating, and meeting space for students, but soon became a popular spot for noontime dances [Figures 14-16]. Initially labeled the Recreation Patio by Ralph D. Cornell, it would just be dubbed "The Patio" by students. It would be the last area of the campus developed until the 1950s. The outdoor floor was initially covered with bricks, but in the 1960s, it was replaced by concrete. The rectangular-shaped Patio area lost some of its space when the new Library and Learning Resource Center was constructed in 2006 but remains a popular social spot.

Still used as open space, the Patio contains movable tables and chairs sheltered from the sun by a wooden and lath structure supported by nine two-foot-square brick columns which are topped by a synthetic metal/cloth covering. A concrete handicapped ramp on the north side, added in the 2000s, provides access to the Classified Staff Lounge (Room 844). Vending machines are positioned along the north wall, along with two restrooms. A small staff/faculty parking lot is accessible through a breezeway from The Patio.

Quad: Contributing Site

The original layout of the college envisioned a central, rectangular open area, or quadrangle, that would be defined by the placement of multi-story buildings on all four of its sides. Originally labeled the Assembly Lawn, the quarangle – or the Quad – was designed to have walkways to connect the surrounding campus buildings, each of which were designed to have its main entry facing the Quad. A formal design of this large open space was never realized; the start of World War II ended all construction and landscaping activities on the campus. Some of the concrete walkways were constructed prior to the war, but over the years there have been several

Fullerton College Historic District

Orange County, CA
County and State

Name of Property

modifications and additions to the hardscape and landscape features within this large space. Over the decades, the Quad has been used for a wide variety of events, including election campaigns, parade float displays, job fairs, frizbee contests, concerts, protests, and a love-in.

The Quad area, if defined as the space between the faces of the surrounding buildings, is approximately 1.37 acres. Its shape is primarily square, but it runs a bit longer in the north-south direction than the east-west direction. Concrete walkways, some with brick or terracotta features, define the perimeter of the quad on all four of its sides, including a wide concrete area at its north end, fronting of the south-facing library building. The Quad has two central concrete walkways that intersect in the middle with a large circular paved area. The 15-foot wide east-west primary walkway leads directly to the entrances of the Commerce Building on the west side and the South Science Building on the east side. The 15-foot-wide north-south primary walkway leads north from the college's main entry from Chapman Avenue to the two-story Library Building. Access from East Chapman is through a concrete walkway that leads to the original six concrete stairs which lead directly up into the Quad [Figure 17].

The present landscaping within the Quad's perimeter walkways consists of Saint Augustine grass (Stenotaphrum secundatum); thirteen long-standing Magnolia Trees (Magnolia grandiflora), in a seemingly random placement throughout the area; and six newly-planted Orchid Trees (Bahimina species). The Magnolia Trees were likely planted sometime soon after World War II, as some of these existing trees are now over 50 feet in height; the thirteen that remain are likely only a fraction of what was initially planted within the Quad area. The original layout of the campus envisioned 32 trees placed in the Quad, with two rows of eight trees on the east and west sides, but it is unknown if this planting was actually carried out. Although plantings have changed, the Quad has always included shade trees and a grassy lawn area [Figures 18-20].

Other features presently found within the Quad area are a number of metal, old-style light standards with a raised concrete base, metal seating furniture, and metal trash recepticles; all are of recent fabrication or acquisition and placement.

D. and M. (Davies and McDonald) Polychromatic Moorish Tile

A major architectural element of Fullerton College's original buildings is the lavish and unique use of colorful Tunisian/Moorish ceramic tiles that decorate both the interior and exterior of the facilities, including domed cupolas, archways, doorways, and floors. The noteworthy tile, which dramatically contrasts with the buildings' simple white textured walls, adds a decidedly Moorish style to the collegiate facilities. The colorful tiles were produced by D. and M. (Davies and McDonald) Tile in Los Angeles, owned by Welshman John Luther "Jack" Davies and John H. McDonald.⁶ The tiles were specially designed by Harry K. Vaughn, who worked closely with a designer only identified as a "Mexican girl".⁷

⁶ The tiles were identified as D. and M. Tile by historian Steve Soukup through the Tile Heritage Foundation in Healdsburg, California. Steve Soukup, email message, December 14, 2021.

⁷ Harry K. Vaughn, "Fullerton College: A School Plant Designed for Maximum Safety and Efficiency," *The Architect and Engineer* vol. 130, no. 2 (July 1937): 18.

	Fullerton	College	Historic	District
--	-----------	---------	----------	----------

Orange County, CA

Name of Property

County and State

The tiles, which have a watercolor appearance, were part of the Tunisian and Moorish lines produced by D. and M. Tile, and range in size from small mosaic tiles to 8-inch by 8-inch tiles, with the predominate colors blue, green, mauve, yellow, orange, and tan.

Fullerton College Historic District Noncontributing Structure and Buildings

The historic district includes one noncontributing structure – service tunnels that run under the campus – and four collegiate buildings that surround the Quad. One of the buildings, the Applied Arts/Humanities (500) Building, constructed in 1962, is expected to be demolished and replaced by a new Hispano Moresque structure more compatible with the historic buildings. The three recent buildings – the Library and Learning Resource Center (2005), the College Center (2008), and the South Science Building (2011) – are part of the 2000 College Image Plan to construct facilities that harmonize with the original PWA/WPA structures.

Service Tunnels: Noncontributing Structure

Using PWA and WPA funds starting in 1935, architect Harry K. Vaughn was charged with building service tunnels for plant workman from a powerhouse east of Lemon Street to the various buildings on the college site [Figure 21]. The service tunnels run south under Lemon Street, then north and south toward East Chapman Avenue, connecting to the basements of the buildings on both sides of the Quad [Figure 22]⁸. Water-proofed, the tunnels (approximately 2,137 feet of catacombs) provided protection and accessibility for steam lines; hot/cold water mains; gas, air, electrical, and sewage lines; and conduits for the school public address and school telephone wires. During World War II, administrators planned to use the tunnels during air raids, and during the 1950s, were a civil defense site used to store food, water, and other emergency supplies. Over time, the tunnels became a concern, and there were structural problems on small sections of the tunnel network. During later renovation projects, some of the tunnels were filled in with concrete and wiring and plumbing were re-routed. The underground tunnels are a noncontributing element of the nomination, but still remain a part of student lore, with many locals believing them haunted.

Applied Arts/Humanities (500) Building (1962): Noncontributing Building

Constructed in 1962, at a cost of \$669,650, the two-story Applied Arts/Humanities Building (33,296-square feet) was originally designed to include six classrooms, two large lecture halls, and 30 faculty offices for such subjects as data processing, merchandising, medical and dental assistance, journalism, and foreign languages. Over the decades course offerings and programs were dropped or changed, and the building now serves as classroom and office space for humanities, fashion design, and interior design programs, as well as housing the Veterans Resource Center and the UMOJI Community Program (United and Mobilizing Opportunities for Justice and Access).

⁸ Utility Tunnels Map: Junior College Plot Plan of the Fullerton Union High School District of Orange County, Including Plan and Detail of Grading, Sidewalks, Walls, Sprinkling System, and Planting, 1934. On file, Fullerton Public Library, Local History Room.

⁹ Library to be Named for Ex-College Head." Los Angeles Times November 15, 1962.

	Fullerton	College	Historic	District
--	-----------	---------	----------	----------

Name of Property

Orange County, CA
County and State

Designed by Connor and Taylor, the rectangular-shaped Mid-Century Modern building is situated in the northeast section of the Quad area, west of the Library and Learning Resource Center. Students and instructors enter the building from metal and glass doors positioned on all four side of the structure; concrete stairs on the north and south sides provide access to the second-floor classrooms. A glass and metal box elevator, added in the 1990s, on the north side also provides access to the second floor. Aside from a concrete and metal canopy covering the main entry on the west side, surrounded by red brick, the building is devoid of any decoration. A large plate glass display window to the left of the east double aluminum and glass doors is used to display student fashion creations. Fixed wooden windows (eight lights each) along both levels on the exterior provide interior lighting. The building is topped by a flat roof.

Classrooms and offices run along nondescript and utilitarian hallways, which run in both directions, intersecting at the center, where a flight of concrete stairs leads to the second floor. Restrooms are situated near the west entrance. Linoleum flooring and fluorescent lighting is used through both floors. Aluminum and wooden display cabinets are attached to hallway walls on both floors.

The classroom building is in poor condition, and as part of the 2000 Campus Image Plan, is set to be demolished and replaced with a more architecturally compatible building. It remains the only Connor and Taylor Mid-Century Modern building in the Quad area.

Library and Learning Resource Center (800) Building (2005): Noncontributing Building Dedicated October 28, 2005, the Hispano Moresque Library and Learning Resources Center (the 800 Building) was designed by Lucien G. Runge, principal architect and vice president of R²A Architecture in Costa Mesa. Runge carefully studied the campus buildings designed by Harry K. Vaughn and employed architectural elements from the 1930s buildings into his design (e.g., cupola, colorful Moorish tile, metalwork, medallions, etc.). The building was the first one completed under the 2000 Campus Image Plan to revamp the architectural design of the Fullerton College campus. The 1957 Student Union building was demolished to make way for the new library, which was positioned where it was intended to be with the original 1934 master plan. The impressive looking library has become a focal point of the campus, with the large entry space in front of the building often used as a stage setting for events. The library was featured as an outstanding example of new library architecture in the April 2006 issue of *American Libraries*. ¹⁰

The two-story 67,680-square-foot building, with a basement, houses the William T. Boyce Library and the Academic Support Center (e.g., Math Lab, Writing Center, Tutoring Center, etc.), which has separate entrances along the west and north sides of the structure. Students enter the library proper through two sets of metal and glass doors positioned on the front (south) side of the building, which faces the Quad. A handicapped ramp is situated to the right of the front door. The front of the building bows out into a half circle supported by four circular concrete

¹⁰ "Libraries = Cultural Icons," *American Libraries* vol. 37, no. 4 (April 2006): 32. https://search-ebscohost-com.lib-proxy.fullerton.edu/login.aspx?direct-true&db=llf&AN=502980510&site=ehost-live&scope=site">https://search-ebscohost-com.lib-proxy.fullerton.edu/login.aspx?direct-true&db=llf&AN=502980510&site=ehost-live&scope=site">https://search-ebscohost-com.lib-proxy.fullerton.edu/login.aspx?direct-true&db=llf&AN=502980510&site=ehost-live&scope=site (accessed June 14, 2020).

	Fullerton	College	Historic	District
--	-----------	---------	----------	----------

Name of Property

Orange County, CA

County and State

pillars. Most of the windows are concentrated on the south side, with square and rectangular-shaped metal and glass windows running across the entire front façade. The northwest corner of the second story features an outdoor patio area for special events.

The interior includes the typical arrangement for most academic libraries in the United States. The first floor contains standard service points – reference/research services, check-out, reserves – and a commons computer area; the second floor houses print materials, such as books and periodicals, a bibliographic instruction room, and group study rooms, along with offices for the dean, faculty, and staff. The interior features a dramatic central stairway, a 73-foot-high dome, ornate wrought iron banisters, decorative Moorish tile, and period-style lighting.

College Center (200) Building (2008): Noncontributing Building

Dedicated January 11, 2008, the Student Center (the 200 Building) was designed by Flewelling & Moody of Los Angeles, at a cost of \$21,875,000. The firm also designed the Social Science (1400) Building. Situated in the perimeter of the campus facing East Chapman Avenue, the Student Center is situated on the southeast corner of the Quad. Operated by the Associated Students of Fullerton College, the two-story 20,000-square-foot building is used to provide a variety of services supporting the social, cultural, and recreational pursuits of students. The first floor contains a cafeteria/food court with indoor and outdoor seating; the second floor contains the offices for Associated Students, Student Affairs, and International Students. The Student Center also houses the Cadena Transfer Center, meeting rooms, a game room, a television lounge, and charging stations, as well as a variety of other recreation activities (e.g., board games, a pool table, etc.).

The Hispano Moresque L-shaped building was designed to both harmonize with the new Library and Learning Resource Center as well as the 1930s PWA and WPA buildings. Spanish and Moorish architectural elements include arched doorways and windows; arched corridors and walkways; period-styled metal and glass exterior wall sconces and hanging pendant lights; wrought iron railings; and a flat red tile roof. Most students enter the building from the west side facing the Quad, which features an arched recessed entryway surrounded by colorful 6-inch square Moorish-styled ceramic tiles that are blue, green, pink, black, and orange. Entrances are also located on the north and south sides, as well as via concrete stairs on the east side accessible from the sidewalk that runs along East Chapman Avenue. The food service/eating area, which is also used for convocations, features coffered ceilings, large hanging pendants, and blue and red stained glass arched windows. A dramatic stairway with wrought iron railings at the west entrance leads to the second floor.

South Science (400) Building (2011): Noncontributing Building

Dedicated January 18, 2011, the South Science (400) Building provides classrooms, laboratories, and other accommodations for physics, biology, anatomy/physiology, environmental science, marine biology, and chemistry courses, as well as a large lecture hall. Similar to the other new facilities added to the Quadrangle area in the 2000s, the Hispano Moresque styled facility was designed by Lucien G. Runge of R²A Architecture to fit contextually within the campus's original historic buildings. The two-and-a-half-story, 66,000-square-foot building repeats a number of architectural features – cupola, Moorish-styled ceramic tiles, portal façade, crenellated

	Full	lerton	College	Historic	District
--	------	--------	---------	----------	----------

Name of Property

Orange County, CA County and State

arch, decorative molding, exterior stairways, etc. – present in both the contributing Commerce/Business Education and Technical Trades buildings.

Elevators are available on the east and south sides of the building, but students can also use an interior stairway with decorative wrought iron railings or exterior concrete stairways on the north side that lead to breezeways or arched corridors. Lit by natural light during the day and glass and metal period-styled hanging pendants, the walkways lead to classroom entrances on the second and third floors. The main horseshoe arched entryway, off the Quad, is surrounded by 6inch-square Moorish-styled ceramic tile.

The first-floor interior off the Quad leads into offices and auditorium space, while the upper floors are reserved for science classrooms and laboratories. Immediately adjacent to the entrance on the south wall is a glass-fronted information booth. Positioned also off the south side, is a hallway of Division Offices (Room 411) that is accessible through a wooden and glass door. Opposite the offices is an auditorium. The first floor includes custodial rooms, storage rooms, restrooms, an elevator, and concrete stairs that lead to classroom space on the second and third floors. Tan, 8-inch-square tiles line the floors. The upper floors consist of laboratories and classrooms.

Alterations and Integrity

The original buildings on the Fullerton College campus designed by Harry K. Vaughn and Paul O. Davis, Sr. in the mid-1930s and early 1940s are still primarily intact and unaltered. When additions and alterations have occurred, they have been in ways that have not destroyed these buildings' original architecture. For example, the structures that were added in the 1990s to house the elevators for handicapped accessibility to the second floors of the Commerce/Business Education and Technical Trades Buildings are detached from each of these structures' northfacing facades; so, while the views of these buildings' exteriors are partially hidden, the original architecture has not been altered. Similarly, the 1962 one-story addition on the south side of the Administration and South Science Building partially hides the south-facing walls, but the addition was positioned ten feet away from this building's south wall, so its exterior façade has not been destroyed, just partially hidden.

There are, however, some locations where later construction has altered the original exterior architecture. The original ground level façade on the east side of the Technical Trades Building, at its north end, is no longer intact due to the one-story, brick-walled addition in the 1960s. The east end of the south-facing wall of the Administration and Social Science Building is no longer intact due to the 1955/56 addition that extends southward from this building. The original southfacing main entry to the Administration and Social Science Building at the west end is now hidden by another 1960s addition. Lastly, the west section of the Locker Room and Student Union Building has undergone alterations, primarily on its side facing the interior Patio area; the original canopy along this side of the building (similar to that which still exists along the other two sides facing the Patio area) has been removed to accommodate an enlargement of the building area.

	Fullerton	College	Historic	District
--	-----------	---------	----------	----------

Name of Property

Orange County, CA

County and State

Despite the various additions and modifications that have occurred since the original construction, these four buildings still retain integrity with their setting and as keystones within the layout of the Fullerton College Historic District. The architectural design still exhibits fine craftsmanship and with materials that have outstanding durability. All of the elaborate and refined design features of the portal facades are firmly in place and, remarkably, show no wear from the 85 years of exposure from the public as well as natural weathering. The various rooftop elements, each different from building to building – ranging from ornamental touches at end walls to those features that rise above the low-pitched gable roofs – provide a sense of individuality of design. Because virtually all the original design features of these buildings are retained, there is a feeling of historic integrity. Within the recent past the campus has greatly evolved, and the three new buildings that have been constructed portray an architectural style that compliments the Vaughn-styled buildings. The campus core now enjoys a cohesive appearance and an overall feeling of unity with the re-establishment and use of the Hispano Moresque architecture developed by Vaughn for his two-story buildings.

The District's buildings have not been moved and retain integrity of location, and while some new structures have been added to the immediate area surrounding the college, the campus is still situated in an older established neighborhood composed of historic single-family homes, bungalow courts, and small apartments. The intended character of the grounds has been maintained, especially in relationship to the campus buildings, and the continual use of classrooms and offices each semester by new and returning students adds to the integrity of feeling and association. Fullerton College has always been considered one of the mainstays of the community, and the carefully planned layout of the campus, along with its notable architecture, still makes it one of the most recognizable spots in the city.

Fullerton (Name of Pro	Collego	ge Historic District Orange County, Control County and State
		ment of Significance
Appli	cabl "x"	e National Register Criteria in one or more boxes for the criteria qualifying the property for National Register
X	A.	Property is associated with events that have made a significant contribution to the broad patterns of our history.
	В.	Property is associated with the lives of persons significant in our past.
X	C.	Property embodies the distinctive characteristics of a type, period, or method of construction or represents the work of a master, or possesses high artistic values, or represents a significant and distinguishable entity whose components lack individual distinction.
	D.	Property has yielded, or is likely to yield, information important in prehistory or history.
		Considerations in all the boxes that apply.)
	A.	Owned by a religious institution or used for religious purposes
	В.	Removed from its original location
	C.	A birthplace or grave
	D.	A cemetery
	E.	A reconstructed building, object, or structure
	F.	A commemorative property
	G.	Less than 50 years old or achieving significance within the past 50 years

Orange County, CA
County and State

Illerton College Histo me of Property	ric District	_	
inc of Froperty			
Areas of Signific (Enter categories ARCHITECTU) EDUCATION	from instructions.) RE		
Period of Signifi _1935 to 1942	cance		
Significant Dates1936, 1938, 194	s 0, 1941		
	Criterion B is marked	l above.)	
Cultural Affiliat N/A			
Architect/Builde Vaughn, Harry K Davis, Paul O. (an	. (architect)		

Strona, John P., Sr (builder) Moore, Oscar Thomas (builder)

Fullerton	College	Historic	District

Orange County, CA County and State

Name of Property

Statement of Significance Summary Paragraph (Provide a summary paragraph that includes level of significance, applicable criteria, justification for the period of significance, and any applicable criteria considerations.)

The Fullerton College Historic District is eligible for the National Register of Historic Places at the local level of significance under Criterion A in the area of Education for its role in the development of postsecondary schooling in Fullerton and Orange County, and under Criterion C in the area of Architecture as locally significant examples of collegiate architecture. One of the mainstays of the community, Fullerton College has been a major educational contributor to Fullerton and Orange County's growth and prosperity. The college has had a significant social impact on the education of Fullerton and Orange County residents, filling an educational void in the community. The center of student life since 1936, the Fullerton College Historic District encompasses the historic core of the college with its original design and buildings for what is now California's oldest continuing operating two-year college and Orange County's longest existing college of any kind. The historic district represents the new beginnings of the college when it separated from the adjacent high school, forming and developing not only a formal campus but a new educational identity. Laid out and constructed using New Deal funding, the historic district was the most ambitious PWA/WPA building project in Fullerton's history, and the only college constructed using federal relief funds in Orange County. The campus core stands as a legacy of New Deal programs and serves as an excellent example of collegiate resources made possible by public work projects. The impressive original buildings remain the heart of the college and are still used as administrative offices and classrooms. Collectively, the buildings are striking examples of Hispanic Moresque architecture applied to an education setting. The original buildings are a remarkable creation, unique in Fullerton for their style and combination of buildings and landscape. The period of significance, 1935 to 1942, represents the evolution and physical development of the campus during its critical first years.

Narrative Statement of Significance (Provide at least one paragraph for each area of significance.)

General Overview of Fullerton College

Early Years, 1913-1934

In 1907, California became the first state in the nation to enact legislation creating public junior colleges. The 1907 law allowed the board of trustees of a high school district to provide postgraduate courses in a high school. 11 Many Fullerton residents staunchly believed that a local college was needed to train students for jobs that the town would need in the future and quickly pushed for a new college. It was not until April 25, 1913, however, that the College Department

¹¹ Carl G. Winter, *History of the Junior College Movement in California*, Bureau of Junior College Education Release No. 20 (Sacramento: Calif. State Dept. of Education, 1964), 10. https://files.eric.ed.gov/fulltext/ED346902.pdf (accessed May 10,2020).

Fullerton College Historic District

Orange County, CA
County and State

Name of Property

was launched by a unanimous resolution of the Fullerton Union High School District Board of Trustees, with Fullerton becoming the sixth city in California, following Fresno, Santa Barbara, Hollywood, Los Angeles, and Bakersfield, to establish a junior college. Over the decades, junior colleges would dissolve or suspend or discontinue classes, and Fullerton College is now the oldest community college in continuous operation in California. It is also Orange County's longest-living college of any kind. At its founding, the college was a two-year postgraduate extension of the high school curriculum, but in 1922, it was reorganized as an independent institution. (The high school and college were part of the Fullerton Union High School and Junior College District until 1965, when the North Orange County Community College was created, comprised of Fullerton and Cypress community colleges.)

Fullerton College opened for classes on September 15, 1913, with an enrollment of twenty-eight male and female students. Constructed in 1903, the College Building was moved from the old high school site to the campus and served as headquarters, but for the next twenty-three years, high school and college students shared the same classroom buildings, and, in some cases, the same instructors. "Only partial segregation of work was possible, and, frequently the same equipment and rooms were used by the high school at one time and by the college at another time during the day." From the start, regular university classes were given, and credits earned at Fullerton College were accepted at Stanford University and other higher institutions of learning. By 1931, the biggest educators in the nation, including the University of California system and the Throop School of Technology (now the California Institute of Technology), were accepting Fullerton College transfer students. Local residents were proud of the new college, and even though Fullerton had only about 4,000 residents in 1913, promotional literature often touted the still-fledgling rural city as a "college town".

Although the school district trustees were pressed by residents and students alike to establish a separate campus for Fullerton College, the trustees concentrated solely on the high school facilities throughout the 1920s and early 1930s. In 1919, influential architect Carleton Monroe Winslow, Sr. (1876-1946) was hired to create a master plan for Fullerton Union High School. That same year, Winslow was hired as campus architect, and he designed multiple buildings in an elaborate Spanish Colonial Revival style. He supervised the campus layout and new construction before handing off supervision of the long-range project to his assistant architect and engineer Harry K. Vaughn. Working with Charles Hart and other manual and industrial arts instructors, Vaughn implemented a cost-saving and practical hands-on program where the high school students would produce tiles, wrought iron fences, lighting fixtures, and other building features that he would incorporate into each new building. Vaughn further cemented his relationship with the school district by designing the personal residence of Superintendent Louis E. Plummer (104 Park View Drive) in Fullerton in 1925.

¹² Louis E. Plummer, *A History of the Fullerton Union High School and Fullerton Junior College 1893-1944* (Fullerton: Fullerton Union High School and Junior College, 1949): 138.

¹³ Marjorie Bishop, "The History of the Junior College," *The Pleiades Annual* (Fullerton: Fullerton Union High School, 1914): 55.

¹⁴ "Local College Is Recognized; Noted College Educators Approve Higher Courses Now Offered at Fullerton High," *Fullerton News Tribune* December 13, 1931.

	Full	lerton	College	Historic	District
--	------	--------	---------	----------	----------

Name of Property

Orange County, CA
County and State

Development and Construction, 1935-1942

Realizing that the school district could develop a new college campus using New Deal relief funds, the Board of Trustees purchased 14.54 acres of the southern portion of the 50-acre Dixie (1862-1949) and James C. Sheppard, Sr. (1857-1927) orange and walnut ranch in August 1934. Using surplus funds, the trustees paid \$29,980 (\$2,000 an acre) for the land, which was located on East Chapman Avenue just across Harvard Avenue (now Lemon Street) from the high school. The trustees discussed the advantages and disadvantages of formal and informal plans, but adopted the formal plan developed by influential Los Angeles landscape architect Ralph D. Cornell in 1934. Cornell was not an unfamiliar figure in Fullerton, having addressed the Fullerton Kiwanis Club on park development in 1926, the first time in his career he was working without a business partner and was eager for the commission. His development of the Fullerton College master plan would lead to his employment in 1935 as landscape architect for the 21-acre La Palma Park in Anaheim, the second park built in the city. Constitution of the second park built in the city.

Cornell's master plan reflected the workable and coherent building and open space relationship he favored for educational institutions. The vacant land was spacious enough to provide each building with an individual setting and generous open space that worked cohesively with the surrounding buildings. The plan anticipated a later expansion of the campus, but the original buildings were expected to fit the "anticipated needs" of the student population into the 1950s. School board members hoped to complete all of the buildings and landscaping in ten years, but the end of federal relief programs and the start of World War II stopped all construction. Grassy lawns were added in the front and Quad areas, but Cornell's landscaping plans, expected to be completed at the end of the massive project, were never completed.

In March 1935, Harry K. Vaughn, who had been working intermittently at the high school, was employed to give his entire time as resident architect for Fullerton College. Vaughn, who had a number of addresses throughout the 1920s, felt comfortable enough in his new full-time position to move from the Longine Apartments (1520 South Mariposa Avenue) in Los Angeles to the Dewella Apartments (234-236 East Wilshire Avenue, Apt. #1) in Fullerton in 1935, quickly establishing an office on the fourth floor of the downtown Chapman Building.

Aside from a two-month stretch when he was hospitalized and bedridden with appendicitis in early 1938, ²⁰ Vaughn was almost a daily presence on the college campus. A superb draftsman, Vaughn personally created all the plans for four buildings on the campus. ²¹ He was given a staff of assistants, most notably building superintendent William (Willie) P. Potter (1896-1957), a noted local builder and former Fullerton City Councilman. Potter closely monitored the

¹⁵ "Board Buys 14.54 Acres for College," *Santa Ana Daily Evening Register* May 31, 1934; "\$29,980 Deal Completed by School Board," *Santa Ana Daily Evening Register* August 31, 1934. The Board of Trustees continued to purchase Sheppard Ranch acreage as the college expanded, including an additional five acres in 1940 for \$5,000. ¹⁶ Louis E. Plummer, *A History of the Fullerton Union High School and Fullerton Junior College 1893-1943*

⁽Fullerton: Fullerton Union High School and Junior College, 1949): 138. ¹⁷ "Parks Discussed at Kiwanis Meet," *Santa Ana Register* April 6, 1926.

¹⁸ "Sign Architect for Park," Santa Ana Daily Evening Register December 19, 1935.

¹⁹ "New Fullerton School Opened to Inspection," Santa Ana Daily Evening Register October 27, 1936.

²⁰ "Plummer Still Recovering," Fullerton JC College Weekly Torch March 25, 1938.

²¹ Vaughn's drawings and plans are on file in the Fullerton College Library Archives.

Fullerton College Historic District
Name of Property

Orange County, CA

County and State

construction of each college building, keeping detailed records, and assisted in the layout of the water system, including the placement of drainpipes and the sprinkling system. Vaughn also depended upon plant superintendent Elvin A. Ames (1884-1976), who was responsible for submitting plans on time and negotiating with federal officials. Instructor Earl S. Dysinger, an audio-visual specialist, was hired to photograph the new buildings.

As he had done at the high school, Vaughn relied on college students to produce wrought iron railings, ceramic and terracotta tiles, light fixtures, and other architectural features for each new building, and Ames served as the liaison between the architect and the various student projects. All of the new equipment purchased for the shop buildings on campus was professional grade so that graduating seniors could move into manufacturing jobs without additional training. From 1941 to 1942, Vaughn also designed, then supervised the construction of, a new \$150,000 Fullerton WPA library, now the Fullerton Museum Center, and frequently walked the short distance between Fullerton College and the library.

Starting in 1935, Vaughn began submitting requests for federal aid money, with the first funds received allocated for college design planning, the construction of service tunnels linking the high school and college, and the initial grading and layout of the campus. The first area of the campus laid out was the quadrangle, known as the Quad, with contractor John P. Strona, Sr. starting construction on the first campus project in February 1936, a two-story structure designed to house the commerce or business department.²⁴ At the stroke of 11:00 a.m. on March 12, 1936, hundreds of students, teachers, and administrators, led by the Fullerton College Band, left the old campus for the new one for the ground-breaking ceremony for the Commerce/Business Education Building. Jaycee collegians cheered during the cornerstone laying ceremony as an imperishable copper tube that contained the names of the entire student body and faculty were buried in cement.²⁵ Because the Commerce/Business Education Building was the first structure on the campus, construction was closely watched by students and residents alike. The building opened for public inspection on October 26, 1936, with over 2,500 people visiting the campus and two floors of classrooms.²⁶ Half of the 1,000 students attending the college took courses in the new building during the fall semester.²⁷ The final cost of the project was \$148,778, of which the federal government furnished \$51,000 through the PWA program.

²² "Mill and Cabinet Class Work Under Factory Conditions," Fullerton JR College Weekly Torch February 24, 1939.

²³ "Fullerton Hails Library; Dedication of \$150,000 Structure Today Opens Three-Day Observance," *Los Angeles Times* January 22, 1942.

²⁴ "Work Started on College Building," Santa Ana Daily Evening News January 4, 1936.

²⁵ "Ground to Be Broken on Campus Tomorrow," *Los Angeles Times* March 11, 1936; "Cornerstone Ceremony Is Held by College Students; Building Ready Next Fall," *Santa Ana Daily Evening Register* March 13, 1936; "Student Crowds Witness Historic Sealing of New College Building Archives," *Fullerton District Junior College Weekly Torch* March 20, 1936; "Junior College Campus Dedicated at Ceremony," *Fullerton News Tribune* March 12, 1936. "New Jaycee Building Open to Public Inspection; Hold Open House Here Oct. 26 as First Campus Unit Is Dedicated," *Fullerton Jr. College Weekly Torch* October 23, 1936; "New Fullerton School Opened to Inspection," *Santa Ana Daily Evening Register* October 27, 1936; "First Building at New Junior College Viewed," *Fullerton News Tribune* March 25, 1936.

²⁷ "High School Left for New Class Rooms," Fullerton JR College Weekly Torch September 25, 1936.

Fullerton College Historic District

Orange County, CA
County and State

Name of Property

The Commerce/Business Education Building was selected as the first building to be constructed, because officials and instructors believed that business courses would be the most likely to lead to employment. One of the responsibilities of Ralph R. Snyder, the head of the Business Department, was the counseling and placement of students in available job positions after completion of their coursework.²⁸ The building also had a working bank, the only institution of its kind in the United States, run by students but under the direction of the Board of Trustees.²⁹ The bank distributed monthly checks to the 200 students enrolled in the National Youth Administration (NYA), a New Deal agency that focused on providing work and education for Americans between the ages of 16 and 25. Enrollment ranged between fifteen and twenty percent of the student body, with NYA students working as laboratory, shop, clerical, and library assistants. Others worked on the campus grounds and even assisted in the construction of campus buildings.³⁰

Harry K. Vaughn was proud of the completed Commerce/Business Education Building and published an article in the July 1937 issue of *The Architect and Engineer* detailing with photographs and floorplans the building's exterior and interior features. The building was also featured in a photographic survey of the best and most remarkable buildings constructed by the PWA: *Public Buildings: A Survey of Architecture of the Projects Constructed by Federal and Other Governmental Bodies Between the year 1933 and 1939 with the Assistance of the Public Works Administration.* ³²

Although students and instructors alike wanted the Science Building to be the next one constructed, the trustees selected the Administration and Social Science Building instead because they thought it would attract a large number of students to the new campus and would "better symbolize a separate and individual institution." Designed by Harry K. Vaughn and constructed by an unidentified Los Angeles building firm, the Administration and Social Science Building was completed in February 1938, at a cost of \$165,420, of which the PWA program furnished \$68,159.³⁴

The Administration and Social Science Building housed the administrative offices of the college on the main floor, with the second floor containing large classrooms and connecting hallways.

²⁸ "Record of JC Business Education Department Shows High Job Mark," *Fullerton JR College Weekly Torch* February 21, 1941

²⁹ "College Bank Considered Finest Course in Nation," Fullerton JR College Weekly Torch February 17, 1939.

³⁰ "National Youth Administration to Issue Jobs to Two Hundred Needy Fullerton College Students," *Fullerton JR College Weekly Torch* September 25, 1939.

³¹ Harry K. Vaughn, "Fullerton College: A School Plant Designed for Maximum Safety and Efficiency," *The Architect and Engineer* vol. 130, no. 1 (July 1937): 13-18.

³² C. W. Short and R. Stanley Brown, *Public Buildings: A Survey of Architecture of Projects Constructed by Federal and Other Governmental Bodies Between the Year 1933 and 1939 with the Assistance of the Public Works Administration* (Washington, D.C.: Government Printing Office, 1939):268-269. https://archive.org/details/publicbuildingss00unitrich (accessed June 10, 2020).

³³ William T. Boyce, "Dean W. T. Boyce Writes Open Letter," Fullerton JR College Weekly Torch February 4, 1938

³⁴ "Fullerton Junior College Completes \$156,000 Unit," *Los Angeles Times* February 6, 1938; "Money Granted for Second New Jaycee Building," *Fullerton JR College Weekly Torch* October 30, 1936.

Fullerton College Historic District

Orange County, CA
County and State

Name of Property

More importantly, the first floor contained two large student-study and lounge rooms – one for men, another for women – with an ample kitchen connected to the women's lounge.³⁵ Radios were added to the lounges in February 1939,³⁶ and a terracotta paved area outside the lounges served as the first dance space on campus starting in March 1939.³⁷ Prior to construction of these private student lounges, the college students had no separate place to meet, sharing outdoor space in the Bull Ring, a concrete enclosure on the high school campus with seating encircling an oak tree.³⁸ The college student newspaper, the *Weekly Torch*, frequently published editorials calling for the end of "high schoolism" on the college campus,³⁹ and the lounges were a positive step toward realizing "a lasting dream of having campus" of their own "free from ties with the high school."⁴⁰

Work on the third campus building, the Technical Trade Building, began in January 1937, ⁴¹ with students moving into the building for classes in late 1938. ⁴² Over \$60,000 was spent on up-to-date equipment. ⁴³ The final cost of the WPA building came to \$213,193, with the federal government furnishing \$116,297. Construction of the building provided jobs for 206 skilled and unskilled laborers. ⁴⁴ Of the same size and general exterior appearance as the Commerce/Business Education Building, the Technical Trades Building contained a print shop, drafting room, welding room, a mill and cabinet workroom, an ornamental iron shop, and a machine shop. The college students no longer wanted to share the library on the high school campus, so the second floor housed a temporary library which was expected to be moved into a newly constructed library building in 1942/43. Some of the industrial and manual arts work done in the building would later be moved to the Industrial Arts/Shop Building completed three years later.

In July 1938, the PWA approved its last building on the campus – the Locker Room – for \$12,193.⁴⁵ Completed by a local contractor in 1939, it would be the last building designed by Harry K. Vaughn on the campus.⁴⁶ The Spanish Colonial Revival wood and stucco building, the first unit of a planned three-wing service structure, housed lockers and furnished restroom facilities for college students.

³⁵ "Purpose of New Lounges Defined for Collegians," Fullerton JR College Weekly Torch February 18, 1938.

³⁶ "Jayseeites Finally See Dream Shape Up; Lounges to Be Equipped with Radios," *Fullerton JR College Weekly Torch* February 24, 1939.

³⁷ "Gates to Swing Wide at Weekly Dance in Jaycee Lounge," *Fullerton JR College Weekly Torch* February 24, 1939.

³⁸ Diane Oestreich, The History of Fullerton Union High School 1893-2011 (St. Louis: Reedy Press, 2011):112-113.

³⁹ "An Open Letter [Editorial] ...," Fullerton JR College Weekly Torch February 4, 1938.

⁴⁰ "Jaycee 'Bull Ring' Dealt K-O Punch as New Lounges Opened," Fullerton JR College Weekly Torch March 11, 1938.

⁴¹ "College Work Starts Jan. 13," Santa Ana Register January 9, 1937.

⁴² "Three Buildings Complete in Huge Campus Program," *Los Angeles Times* January 22, 1939; "Progress of New Building Defined as Interest in Construction Wanes before Hornet's Football Spirit," *Fullerton JR College Weekly Torch* October 6, 1938.

⁴³ "New Equipment Makes FJC Tech Trades Supreme," Fullerton JR College Weekly Torch November 10, 1938.

⁴⁴ "Construction Work Starts Jan. 13," Santa Ana Register January 7, 1937.

⁴⁵ "\$12,193 in PWA Funds Granted," Santa Ana Register July 26, 1938.

⁴⁶ "Student Lockers Add Prestige to FJC," Fullerton JR College Weekly Torch February 17, 1939.

Fullerton College Historic District

Orange County, CA
County and State

Name of Property

In January 1940, Paul O. Davis, an Orange County native, was employed as campus architect for Fullerton Union High School. His first assignment was to survey the buildings to assess damage from the Long Beach earthquake of 1933. He was also tasked with designing the new Industrial Arts Building, also known as the College Shop Building, located at the southeast corner of Fullerton College.⁴⁷ Completed in May 1941, the WPA building cost \$76,605, with the federal government furnishing \$37,181. The single-story Spanish Colonial Revival building contained 20,000 square feet of floor space and 21 rooms used for printing, mill and cabinet work, and aeronautics and welding classes.⁴⁸ In 1958, the Industrial Arts Building was demolished by architects Taylor & Conner to make way for an industrial-styled Automotive/Machining/Printing

In 1938, the school district received WPA funding for an east wing addition to the Locker Room, but the Board of Trustees lacked the necessary funds to back the allotment. Funding was eventually obtained, and the new Student Union, constructed by a local contractor for \$23,534, was formally dedicated on April 19, 1940. Matching the architecture of the Locker Rooms, the Student Union was divided into separate sections that housed the student newspaper and annual offices, the college bookstore, and the student body offices. The new bookstore, which formally opened in September 1940, was well received by the college students, who had long complained about walking over to the high school campus to purchase textbooks and school supplies. St

(900) Building. (It appears to be the only New Deal-era building demolished in Fullerton.)

By 1940/41, Fullerton College enrollment had hit an all-time high of 1,664 students.⁵² The campus still had no eating facilities, and students would often go downtown for food, most often to Otto's on Harbor Boulevard, but frequently milled around the campus, resulting in complaints from homeowners still living on Lemon Street.⁵³ Some college students reluctantly used the high school cafeteria, which offered food servings for five cents each. The longtime dream of the students was to have a center "to which the book-weary student could go for a moments relaxation, good food, fellowship, and wholesome recreation without getting food outside of the campus proper".⁵⁴ In February 1941, the Board of Trustees agreed to construct a new luncheon center provided that the Associated Student Body (ASB) funded half of the \$14,000 building cost.⁵⁵ Architect Paul O. Davis completed plans for the building, which he posted on campus, and he offered to draw up plans for the interior, including all equipment and fixtures to be constructed by the shop classes. Students eventually built 12 tables, 72 chairs, counters, and

⁴⁷ "Plans Formulated for New Building," Fullerton JR College Weekly Torch February 9, 1940.

⁴⁸ "F. J. C. Now Has Arts Building," *Santa Ana Register* April 26, 1941; "Industrial Arts Building Done; Classes Move In," *Fullerton JR College Weekly Torch* April 18, 1941.

⁴⁹ "No Funds for Student Union," Fullerton JR College Weekly Torch December 2, 1938.

⁵⁰ "To Dedicate Student Building," *Fullerton JR College Weekly Torch* April 19, 1940; "Building Work Pushed on Fullerton School," *Los Angeles Times* September 4, 1939.

⁵¹ "Bookstore Moved to College Campus," Fullerton JR College Weekly Torch September 20, 1940.

⁵² Louis E. Plummer, *A History of the Fullerton Union High School and Fullerton Junior College 1893-1943* (Fullerton: Fullerton Union High School and Junior College, 1949): 111.

⁵³ "Next Junior College Expansion Move Is for Student Union," La Habra Star November 8, 1940.

⁵⁴ "The Hive' Grows from Dream to Reality Daily," Fullerton JR College Weekly Torch March 21, 1941.

^{55 &}quot;Trustees Award Contract for 'The Hive'," Fullerton JR College Weekly Torch February 21, 1941.

Fullerton College Historic District

Name of Property

Orange County, CA

County and State

cabinets, while the ASB purchased needed equipment.⁵⁶ Fullerton College's mascot is a hornet, and The Hive" was selected as the name for the new building, which would become the west wing of the Locker Room.⁵⁷ School newspaper cartoonist Mary Lou Renken Nichols, later known for her famed head vases, was selected to design special Herbie and Henrietta Hornet tiles for the interior.⁵⁸ Completed by Santa Ana contractor Oscar T. Moore in 1941, The Hive quickly became the most popular building on campus, selling soft drinks, malts, and ice cream, along with hot dogs, sandwiches, and individual pies.

To accommodate more students, the area outside The Hive was paved, with tables, chairs, benches added, along with colored umbrellas to provide a haven for shade-seeking students. The originally brick paved area, which was later covered with concrete, became popular for noontime dances and quickly named the Patio. Funded without any government aid, The Hive and Patio were the last formal areas constructed on the campus before the start of World War II.

Although students thought that Fullerton College had "the finest buildings of any junior college in Southern California", they often complained about the lack of trees, flowers, and grass, with only the Patio, Quad, and campus front entrance providing any landscaped space. ⁵⁹ When construction stopped, plans for landscaping were never completed. Harry K. Vaughn remained resident architect into 1943, finishing up some final projects, then left for other work in San Diego. By 1942/43, enrollment had dropped by fifty percent as students entered the military and war service.

By the start of World War II, the Fullerton College buildings had become a visible landmark in the city and were often featured in real postcards [Figure 23]. Although only one small sign identified the site as Fullerton College, the white collegiate buildings and grassy lawns made it instantly recognizable. Overrun by World War II veterans returning to school under the BI Bill, the college acquired temporary buildings called T shacks in 1946 from the nearby Santa Ana Army Air Base, which were later removed, but the campus remained basically unaltered until a second wave of building in the mid-1950s to the mid-1960s [Figure 24].

Post-World War II Period

Following World War II, enrollment at Fullerton College surged. In 1953, the Board of Trustees selected the Pasadena firm of Taylor, Warner, Nishimoto and Conner (later Taylor and Conner) to formulate a new general plan, with the architectural design of new buildings relegated to William Henry Taylor (1912-1995). The 1934 plan was abandoned, and a series of new buildings were constructed in the 1950s and 1960s, including a science building, gymnasium, student union, and the music-theater arts and art-home economics buildings. Taylor preferred reinforced concrete, boxlike buildings trimmed with metal and red brick facings. The new buildings were architecturally incompatible with the ones designed in the 1930s and 1940s and

⁵⁶ "Woodwork Classes to Construct Hive Fixtures," *Fullerton JR College Weekly* Torch April 18, 1941; "Outright Purchase of Student Hive Equipment Saves Money," *Fullerton JR College Weekly Torch* March 14, 1941; "Public Notice," *La Habra Star* March 14, 1941.

⁵⁷ "The Hive' Selected as New Building Name," Fullerton JR College Weekly Torch November 29, 1940.

⁵⁸ "Ceramic Design Chosen for Hive," Fullerton JR College Weekly Torch May 16, 1941.

⁵⁹ "Campus Has Buildings with No Trimmings," Fullerton JR College Weekly Torch February 28, 1941.

Fullerton College Historic Distric

Name of Property

Orange County, CA

County and State

altered the overall look and feel of the campus. The college did, however, achieve its goal of finally having all courses taught on one campus, and students no longer had to walk between the high school and college.

In 1965, Superintendent Ernest G. Lake announced that William E. Blurock and Associates would replace Taylor and Conner. During this period, more hardscape was added to the campus and landscaping became more severe. Blurock made additions to a few buildings, designed a new bookstore and offices opposite the campus on East Chapman Avenue, and constructed a bridge across East Chapman Avenue to connect the original campus to these new buildings. The additions and new structures were modern in design, and like the Taylor and Conner buildings, did not harmonize with the original PWA/WPA buildings. The postwar buildings also did not wear well.

2000 Campus Image Plan (CIP)/2011 Facilities Master Plan

By 2000, the Fullerton College campus was a patchwork of design styles. The North Orange County Community College District (NOCCCD) hired the Newport Beach architectural firm tBP Architecture to develop a Campus Image Plan (CIP) that retained the traditional look of Fullerton College. Strict guidelines were established to ensure that the architecture of planned new buildings harmonized with the PWA/WPA classrooms and offices. Changes were planned for the entire campus, with the overall plan to be implemented over 15 to 20 years in four phases, with the goal of creating an architecturally unified campus that was pedestrian friendly. The plan called for the demolition of the collegiate buildings designed earlier by William Henry Taylor and William E. Blurock and Associates, and the construction of new structures around the Quad which complemented the New Deal historic buildings. A new Library and Learning Resources Center (2006), positioned in the prominent spot it was given in the 1934 master plan, was constructed, along with a new Student Center (2008) and South Science Building (2011). The three new buildings in the campus core harmonized with the original historic buildings.

In November 2014, voters in the North Orange County Community College District approved bond Measure J, which gave Fullerton College the opportunity to pursue and implement the College's Facilities Master Plan adopted in 2011, including revisions made in 2016. The Master Plan identified additional needed facilities and called for the renovation of some existing buildings. The first building selected for rehabilitation was the Commerce/Business Education (300) Building. Architect Lucien G. Runge, who had designed the new Library and Learning Resource Center and South Science Buildings, prepared the plans and specifications in accordance with the State of California Historic Building Code. Fullerton Heritage performed the peer review to confirm that the significant architectural and historical components of the building would be retained and restored to the greatest feasible extent. The State of California Division of the State Architect checked and approved the construction documents in October 2019. Affecting the Commerce/Business Education Building project was the status of a new campus classroom that began construction in February 2020. That building needed to be

⁶⁰ "New Architects Appointed for Fullerton JC," Los Angeles Times October 21, 1965.

⁶¹ Measure J Community Progress Report 2018/19 (Anaheim, CA: North Orange County Community College District, 2020). Copy on file, Local History Room, Fullerton Public Library.

Fullerton College Historic Distri	C	t
-----------------------------------	---	---

Name of Property

Orange County, CA

County and State

completed in order for the Commerce/Business Education Building occupants to be relocated during its rehabilitation. The new building was completed in 2021.

Restoration plans for the Commerce/Business Education (300) Building were prepared by architect Lucien G. Runge and put out to bid in late 2021. Only pre-qualified bidders were allowed to submit bids, with part of the pre-qualification procedure requiring proof of prior experience with similar restoration projects. Numerous delays were incurred in the process with slow responses by the North Orange County Community College District (NOCCCD) officials to contractor requests for information. The restoration project was further delayed by the Covid-19 pandemic, which upended academic activities as the campus shut down, and the dramatic increase of construction materials and other costs. Both the NOCCCD chancellor and the Fullerton College president resigned, and while the chancellor position was filled after a lengthy recruitment process, there is still no permanent Fullerton College president. Bid due dates were extended several times. By the time bids were submitted, even the lowest bid far exceeded the project budget. As a result, the College District cancelled the project and released the funding.

In the spring of 2022, state funding in the amount of \$31 million was secured by the College District to reclassify the project as a seismic retrofit of the building. The previously DSA-approved restoration plans will be modified to include any seismic upgrades that were not included in the original project plans. Importantly, the Historical Building Code provisions will be applied where conflicts arise between the two project scopes. The bids for this new project are planned for early 2023.

Criterion A: Education

There were a few impermanent business and medical colleges in the late 19th and early 20th centuries in Orange County, but the first postsecondary institution was Fullerton College in 1913. Santa Ana Junior College was organized in 1915, followed by a short-lived Anaheim Junior College, all of which were situated on high school campuses. Building destruction caused by the 1933 Long Beach earthquake forced Santa Ana College to scatter its classes across a number of buildings, some of which were not built for school purposes, 62 and the college would not have a separate campus until 1947. There was public pressure in the early 1930s to establish an Orange County four-year college, but officials could not agree on a location and funding, and one would not be constructed until 1950.

The lack of a formal college in Orange County led to increased pressure by Fullerton residents to establish a Fullerton College campus on land separate from the high school. Residents and students alike wanted an identifiable location known as Fullerton College. What would become California's oldest continuing operating two-year college, and Orange County's longest-living college of any kind, was constructed between 1935 and 1942, the period of significance. The center of student life since 1936, the Fullerton College Historic District encompasses the historic core of the college with its original layout and buildings. The original buildings around the Quad remain the heart of Fullerton College, and the most heavily used area of the campus. Despite

⁶² Louis E. Plummer, *A History of the Fullerton Union High School and Fullerton Junior College 1893*-1943 (Fullerton: Fullerton Union High School and Junior College, 1949): 110.

	Fullerton	College	Historic	Distric
--	-----------	---------	----------	---------

Name of Property

Orange County, CA

County and State

renovations, modernizations, and the construction of new buildings, the historic district remains one of the most recognizable educational spots in Fullerton.

The historic resources in the district represent the formation and development of the campus during a critical period when Fullerton College was forging a separate identity from Fullerton Union High School. The expansive new campus allowed the college to hire new faculty to teach courses not taught at the high school. Administrators and academic counselors had new quarters in what could easily be identified as official college offices. New academic and vocational programs – agriculture, aeronautics, cosmetology, etc. – were added to the curricula. Additional coaches were hired, and new sports, such as golf and bicycling, were offered. For the first time, students could purchase school supplies, clothing, and other items that carried the Fullerton College insignia. A new student manual just for college students was also published.

In the early years, nearly all of the Fullerton College graduates were local or nearby residents, many coming from prominent pioneer families, who transitioned from high school to college without ever having a full college experience. That would change dramatically as the new campus developed. More and more students outside the district enrolled, and by 1939, twelve percent of the student body came from states other than California. ⁶³ By October 1941, nineteen states and 39 communities in eleven California counties were represented in the student body.⁶⁴ Enrollment steadily grew, reaching a new high of 1,164 in 1941/42. Fullerton College was welcoming to all students, and while a number of minority students were enrolled, most of the ethnic enrollment during the 1930s came from the Japanese American population. The Japanese students quickly formed a Japanese Club, whose members gifted the campus a Japanese garden located on the west side of the Administration and Social Science Building. 65 Dedicated on October 10, 1940, the garden was tended by Fullerton College students during World War II, but it was later removed. 66 After Executive Order 9066 was signed on February 19, 1942, the 33 Japanese students enrolled at Fullerton College withdrew and were shipped to the Poston, Arizona internment camp. 67 (Under the California Nisei College Diploma Project in 2010, the Japanese American students were identified and awarded honorary Fullerton College diplomas.)

Fullerton College students also began to develop a strong collective identity during this period. From 1913 to 1935, administrators and teachers went to great efforts to separate the high school and college students, but the college's initial low attendance rate and the high school's lack of space forced the college students to share the library, classrooms, and laboratories, as well as social meeting places. High school and college students also joined the same clubs and school organizations. Articles in the college newspaper, the *Weekly Torch*, frequently noted the lack of

⁶³ "NYA Student Aid Increase Refused," Fullerton JR College Weekly Torch February 17, 1939.

⁶⁴ "Nineteen States Represented in the Study Body," Fullerton JR College Weekly Torch October 17, 1941.

^{65 &}quot;Japanese Students Building Tea Garden," Fullerton JR College Weekly Torch May 29, 1940; "Japanese Club," Fullerton JR College Weekly Torch October 4, 1940.

^{66 &}quot;A Japanese Garden ...," Fullerton JR College Weekly Torch April 10, 1942.

⁶⁷ "More Japs Moved from Coast Area," *Fullerton News Tribune* April 1, 1942; "War: Its Effect on Us," *Fullerton JR College Weekly Torch* March 13, 1942; "Japanese Friends Write of Life," *Fullerton JR College Weekly Torch* November 25, 1942. It is estimated that there were 15 to 20 Japanese Americans enrolled at Fullerton Union High School.

Fullerton College Historic District

Name of Property

Orange County, CA

County and State

separation between the two schools, and editorials often complained about "high schoolism" behavior. The new college campus allowed Fullerton College students to establish their own clubs and organizations, student body offices, library, bookstore, study halls, and other extracurricular activities associated with colleges, such as fraternities and sororities. Many of the rituals and traditions started during this period continue to this day.

As faith in the success of the college grew, students increasingly identified themselves as proud Hornet graduates. While notable Fullerton College students had received some local recognition, the college students were frequently overshadowed by Fullerton Union High School star athletes, scholars, and performers. The college's separate and growing sports teams, musical and dramatic productions, and social and cultural clubs helped the students to form an active community. The *Fullerton News Tribune* and the *Santa Ana Register* increasingly highlighted Fullerton College's activities in their local news sections.

This critical development period was particularly rich in notable Fullerton College students and graduates, which brought recognition to both the college and city of Fullerton. Notable students from the fledgling years of 1935 to 1942 included guitar legend Leo Fender; Dudley R. Boyce, founding president of Golden West College; 1941 Class President Roland E. Tornquist, who would serve as San Bernardino County Assessor; ceramic artist Betty Lou Renken Nichols, whose famed head vases are valued by collectors today⁶⁸; Walter J. Cadman, organizer and first director of the Orange County Crime Laboratory; aviatrix Vivian Cadman Eddy, only one out of 1,000 women (and the only one from Orange County) selected to join the elite Women's Airforce Service Pilots (WASPS) during World War II; Robert E. Stevenson, known as the "Father of Space Oceanography"; and distinguished coach Elva May Swoffer, International Women's Water Ski Champion. Many of the Fullerton College men and women graduates would also go on to serve in the armed forces during World War II.

Criterion C: Architecture

Initially Fullerton residents felt little effect from the Great Depression, but by 1931, over 500 men were unemployed, and by 1933, Orange County's relief rolls contained 17,000 people, nearly 15 percent of the total work force. Banks foreclosed on homes, businesses closed, and the town began to lose residents when many left to find work elsewhere, with the population declining from 10,860 in 1930 to 10,422 in 1940. Despite its conservation and Republican reputation, Fullerton officials applied for and received more federal relief funds than any other city in Orange County. From 1933 to 1942, twenty federal projects alone were undertaken on the high school and college campuses, providing employment for local residents and enhancing the educational environment for students. Aside from Hillcrest Park, which involved the landscaping of 35.6 acres, most of the New Deal projects were small ones, such as the construction of flood-control channels, bridges, roadways, and individual buildings (e.g., Commonwealth Post Office, Fullerton City Hall). In contrast, the Fullerton College project was wildly ambitious, calling for the construction of an entire college in ten years. It would be the only college constructed using New Deal funds in Orange County. It was also the only New

⁶⁸ Maddy Gordon, Head Vases, Etc.: The Artistry of Betty Lou Nichols (Atglen, PA: Schiffer Books, 2001).

⁶⁹ Robert L. Pritchard, "Orange County During the Depressed Thirties: A Study in Twentieth-Century California Local History," *Historical Society of Southern California Quarterly* vol 50, no. 2 (June 1968): 194.

Fullerton College Historic District

Name of Property

Orange County, CA

County and State

Deal project where those using the buildings – the college students – helped to construct the facilities and produce architectural features used in the structures. Although a few years from completion, Fullerton College officials and relief workers did manage to develop Orange County's first formal community college, formulating plans, constructing infrastructure, and completing an impressive assemblage of facilities that are still used today. The formation and development of the campus during its early critical stage was closely monitored by the Fullerton community, and as each successive building was completed, economic confidence grew in the city. Growing faith in the college's educational prosperity led to the doubling of enrollment. Fullerton College's design and development would prove to be one of the most successful New Deal projects in the city's history, with the collegiate buildings serving as excellent examples of educational resources made possible by public works funding.

The architectural style of the PWA/WPA collegiate buildings was strikingly different from other structures in Fullerton, and it marked the only time that the Hispano Moresque style was used in an educational setting. Impressed with Carleton M. Winslow's designs for the 1915 San Diego Panama-California Exposition, Fullerton's movers and shakers invited the architect to visit the city. A major proponent of Spanish Colonial Revival architecture, Winslow gave a series of lectures, accompanied by color view slides, and convinced the Fullerton Board of Trade (later the Fullerton Chamber of Commerce) to adopt the "Spanish style" for its public buildings. The result was a large number of public buildings all designed in the Spanish Colonial Revival style.

Winslow was hired as the campus architect for Fullerton Union High School, designing a series of new Spanish Colonial Revival educational buildings for the campus, with Harry K. Vaughn serving as construction architect. While there was no question that the Fullerton College buildings would have Spanish architectural elements, Vaughn wanted a unique style that would complement but also stand apart from the high school campus. He developed an architectural style, unique to Fullerton, that used Spanish elements with Moorish features. Vaughn used the same style on the nearby Fullerton Public Library, also constructed using federal relief funds, and these are the only Hispano Moresque buildings in Fullerton. What makes the architecture more striking is that the Hispano Moresque style was used in an impressive assemblage of collegiate buildings, unified by shared building materials, scale, setting, and similar details, such as arched entries, cupolas, and Moorish ceramic tiles. Although a number of notable architects (e.g., G. Stanley Wilson, Donald Beach Kirby) designed PWA/WPA buildings in Fullerton, Harry K. Vaughn is the architect most closely associated with New Deal projects in the city.

Building and Landscape Architects

Architect Harry K. Vaughn (1882-1962)

A gifted draftsman, Harry Kenneth Vaughn would work with a number of important and influential California architects – Irving Gill, Octavius Morgan, William S. Hebbard, etc. – before establishing his own practice in 1924. His work in Fullerton on the Fullerton Public

⁷⁰ Rollin A. Marsden, "Choosing an Architecture for a City," *California Southland* December 1919-January 1920: 7-8.

	Fullerton	College	Historic	District
--	-----------	---------	----------	----------

Name of Property

Orange County, CA

County and State

Library and Fullerton College from 1935 to 1942, marked the one time he would be solely responsible for all aspects of major public architectural projects.

Harry K. Vaughn was born in Honey Creek (an unincorporated section of Spring Prairie) Wisconsin on January 8, 1882, the third of five sons born to farmer Daniel Webster "Webb" Vaughn (1858-1888) and Cecilia Belle Sawyer (1856-1924), later Cecelia Belle Aspinal. He attended the local high school for $3\frac{1}{2}$ years and finished thirty subject areas for the American School of Correspondence.

Although sources have Harry K. Vaughn moving to San Diego in 1905/1906, he had some connection to the city beforehand, because he was an early member of the San Diego Rowing Club. Organized in 1888 by thirteen aquatic enthusiasts, the San Diego Rowing Club was the city's most prominent male club, boasting a membership of 1,200 in the 1920s and 1930s, with a large number of civic leaders and important men in the city serving as active members. Rowing Club members moved from boathouse to boathouse, until a new clubhouse, designed by Harry K. Vaughn, opened on January 1, 1900. Prominent architects were asked to submit prospective plans for the boathouse, but club member Vaughn's design mostly won on its lower cost. Located at the foot of Fifth Avenue (525 West Harbor Drive), the San Diego Rowing Club Boathouse was listed on the National Register of Historic Places in 1979.

Under the direction of rowing coach Joseph Courtney, Vaughn became a champion sculler, a form of rowing using a narrow one-person boat propelled by two small oars. The San Diego Rowing Club was affiliated with the Pacific Association of Amateur Oarsmen, which included California and Canadian teams competing in national races as well as races along the Pacific Coast. From 1906 to 1909, Vaughn dominated the scull races, and his athletic fame grew as he won one rowing competition after another up and down the Pacific Coast, with his exploits regularly recorded in newspapers [Figure 25]. Vaughn, who liked to train and practice in the evening, gained somewhat of a daredevil reputation, twice shattering his small craft into pieces in boating accidents, one of which left him clinging to a buoy for hours until rescued.⁷² In 1908, Vaughn was elected Lieutenant of the San Diego Rowing Club and continued to compete in the Senior Class until 1916.⁷³ Just before his death in 1962, Vaughn donated his trophies to the San Diego Hall of Champions in Balboa Park.⁷⁴ In later years, Vaughn turned to motor boat racing and yachting.

In 1906, Vaughn was hired as a draftsman – his first significant professional position – for the influential architectural firm of Hebbard and Gill, remaining with William Sterling Hebbard (1863-1930) when Irving Gill (1870-1936) left the partnership in 1907. While working for Hebbard and Gill, Vaughn, who was living in a San Diego boarding house, started a scrapbook

⁷¹ Joey Seymour, "The History of the Resilient San Diego Rowing Club," *Journal of San Diego History* vol. 57, no. 1-2 (Winter/Spring 2011): 4. http://sandiegohistory.org/journal/v57-1/v57-1seymour.pdf (accessed June 4, 2020).

⁷² "Clings to Buoy 2 Hours after Accident; Harry Vaughn, Champion Oarsman of Southern California Nearly Drowned," *San Diego Union and Daily Bee* August 8, 1907; "Oarsman Crashes into Row Boats, Escapes by Miracle when Frail Shell Collides with Heavier Craft," *San Diego Union and Daily Bee* July 18, 1908.

⁷³ "Officers Named by Rowing Club," San Diego Union and Daily Bee May 13, 1908.

⁷⁴ "Man Who Designed City Buildings Dies," Fullerton Daily News Tribune April 23, 1962.

Fullerton College Historic District

Orange County, CA

Name of Property

County and State

of photographs, renderings, and drawings of buildings around San Diego and Los Angeles for which he was sketching and preparing working drawings. The scrapbook, which reflects a wide variety of architectural styles, is on file at the San Diego History Center. Vaughn left Hebbard to work as a draftsman for Octavius Morgan (1850-1922) and John A. Walls (1860-1922) — Morgan and Walls — from 1910 to 1911 in Los Angeles, and he also displayed his architectural drawings in an exhibition sponsored by the Los Angeles Architectural Club under the direction of Octavius Morgan. He then returned to Hebbard's office in San Diego from 1911 to 1913.

In 1913, Vaughn was hired as a draftsman by notable architect Carleton Monroe Winslow, Sr. (1876-1946), but over time, Winslow would use Vaughn as a superintendent overseeing his major projects, and the two men would work together intermittently into the 1930s. In 1919, Winslow was hired as the architect for Fullerton Union High School and depended upon Vaughn to create the working drawings and then oversee construction of the new buildings. Vaughn served as construction architect for the administration, home economics, library, science, shop, and foundry buildings, along with the power and heating plants. His last building at the Fullerton high school was the Fullerton Union High School Auditorium (1930), listed on the National Register of Historic Places in 1993.

In 1918, Vaughn began taking engineering night classes at the University of Southern California (USC), becoming a certified engineer with the American Association of Engineers in 1920.⁷⁸ The following year, the California State Board of Architecture granted him a certificate to practice architecture,⁷⁹ and in early 1924, he opened offices at 736 South Flower Street in downtown Los Angeles (later 2513 West 7th Street).⁸⁰ A few months later, Vaughn, then age 42, married Helen Gary Allingham (1890-1982), the daughter of inventor and pioneer Tustin doctor Luther W. Allingham (1862-1902).⁸¹ A private secretary at Hoff's Expert Training School, Allingham was also a writer and photographer and early member of the Southern California Women's Press Club, where she was elected recording secretary in 1918.⁸²

Throughout the 1920s and early 1930s, Vaughn often changed residences, and at one point, returned to work as a draftsman for the Quayle Brothers in San Diego. He did complete designs for a Spanish Colonial Revival home for Fullerton school district superintendent Louis E. Plummer (1925), but he often created plans for building projects that were never started. He

⁷⁵ PA 146, Harry Vaughn Architecture Photograph Album, ca. 1920s. On file, San Diego History Center. Photocopy on file, Fullerton Public Library, Local History Room.

⁷⁶ Yearbook, Los Angeles Architectural Club, Second Exhibition (Los Angeles: Los Angeles Architectural Club, 1911).

⁷⁷ "Outline Plans for Buildings on J.C. Tract," Santa Ana Daily Evening Register September 12, 1935.

⁷⁸ Application for Examination by Mr. Harry K. Vaughn to Practice Architecture in the State of California, April 14, 1921; Letter from C. W. Cook, University of Southern California, Los Angeles, to California State Board of Architecture, April 18, 1921. Copy on file, Local History Room, Fullerton Public Library.

⁷⁹ "Licenses Granted New Architects," *The Architect and Engineer* vol. 64, no. 3 (June 1921): 112.

^{80 &}quot;Personal," The Architect and Engineer vol. 77, no. 1 (April 1924): 119.

^{81 &}quot;Wedding Is Announced of the Daughter of Tustin Pioneer," Santa Ana Daily Evening Register June 25, 1924.

^{82 &}quot;Local Woman Leads," Holly Leaves September 7, 1918: 24.

https://www.google.com/books/edition/Hollywood/MtRRAAAAYAAJ?hl=en&gbpv=1&dq=%22miss+helen+allingham%22+holly+leaves&pg=PT52&printsec=frontcover (accessed June 4, 2020).

Fullerton College Historic District

Orange County, CA
County and State

Name of Property

developed designs for another San Diego Rowing Club boathouse, expected to cost between \$60,000 and \$79,000, but the plans were never adopted. In 1927, Vaughn developed plans for a million-dollar development, the South Coast Club, to be built along ocean frontage running between Huntington Beach and Newport Beach. The coastal resort, which was to consist of a Normandy Revival clubhouse and 200 fully equipped beach bungalows, was intended to replace the Negro Pacific Beach Club, which had been completely destroyed by a fire set by an arsonist on January 21, 1926. Construction of the heavily promoted Pacific Beach Club was expected to start in April 1927, but the plan quickly dissolved when funding fell apart. In December 1928, Vaughn's membership in the America Institute of Architects (AIA) was terminated because of failure to pay his dues, but he would be reinstated later.

After his hiring as resident architect for the new Fullerton College campus, Vaughn, who was in his early fifties, moved to Fullerton and opened offices in the downtown Chapman Building, advertising his services [Figure 26]. He remained a resident of Fullerton from 1935 to 1943, becoming an active member of the Orange County Branch of the State Association of California Architects. After completing some final work on the Fullerton College campus, Vaughn moved back to San Diego, opening an office at 2142 Front Street. He then served on the California State Board of Architectural Examiners, working up to the position of senior architect, until his retirement in 1958. He passed away on April 21, 1962, at the age of 80, in his home in San Diego (2141 Albatross Street) and is buried at Mount Hope Cemetery.

Architect Paul O. Davis, Sr. (1896-1986)

Paul Orvan Davis, Sr. was born on September 13, 1896, in rural Garden Grove to Amanda Albertine Paulson and Henry West Davis, a farmer. Davis graduated from Orange Union High School, where as a track star he set an Orange County record for the 50 yard dash, in 1914. While studying architecture and engineering at the University of Michigan in Ann Arbor, Davis joined Tau Eigma Delta, a national honorary architectural fraternity, served on the Board of Directors of the Architectural Society, and was elected an architectural class officer, before leaving to serve in World War I. Pe entered a training camp that supplied officers for the new

⁸³ Patricia A. Schaelchin, *The Little Clubhouse on Steamship Wharf: San Diego Rowing Club 1888*-1963 (Leucadia, CA: Rand Editions, 1984): 19.

⁸⁴ Chris Jepson, "The Rise and Fiery Fall of the Pacific Beach Club," *Orange Countiana: A Journal of Local History* vol. 7 (2011): 33-48; "Arsonists Burn Negro Beach Club," *Santa Ana Register* January 21, 1926.

^{85 \$1,000,000} Beach Club Will Be Built on Orange County Shore Near Newport," Santa Ana Daily Evening Register March 25, 1927; "200 Cottages Will Be Built at Coast Club," Santa Ana Register April 7, 1927.

⁸⁶ Letter from Executive Secretary, American Institute of Architects to Harry K. Vaughn, February 7, 1929. Copy on file, Local History Room, Fullerton Public Library.

⁸⁷ "Harry K. Vaughn [Advertisement]," Fullerton Daily News Tribune, 50th Anniversary Issue, 1941.

⁸⁸ "Architects Talk on Public Service," Santa Ana Register November 27, 1940; "Architects Hold Luncheon Here," Santa Ana Register March 24, 1942.

⁸⁹ Letter from Harry K. Vaughn to Frank Cronin, Executive Secretary, State Board of Architectural Examiners, August 17, 1958. Copy on file, Local History Room, Fullerton Public Library.

⁹⁰ "H. K. Vaughn Dies; Architect," San Diego Union April 22, 1962.

⁹¹ "Orange Athlete Doing Big Things," Santa Ana Register, March 15, 1915.

⁹² "Five Student Council Men Do Not Return This Year," *The Michigan Daily*, October 5, 1917. https://digital.bentley.umich.edu/midaily/mdp.39015094733675/29 (accessed May 5,2020).

Fullerton College	<u> Historic Distric</u>	t
Name of Property		

Orange County, CA County and State

selective service Army and eventually served in France from 1917 to 1918 as a 2nd Lieutenant in the United States Army Air Service, a forerunner of the United Stated Air Force. 93

After World War I, Davis received an aeronautical engineering certificate from the Massachusetts Institute of Technology (MIT) in 1919, then returned to the University of Michigan where he received a B.S. in architecture in 1920. In 1921, he received a Diploma of Merit at the Pan-American Congress of Architects Exhibition held at Montevido, Uruguay, 94 and two years later, placed first in the Paris Prize architecture competition. 95 In 1925, Davis married Sarah May Crawford, a Georgia native, and the couple had two sons: Ronald Crawford Davis and Paul Orvan Davis, Jr.

Davis maintained a lifelong connection to Orange County, maintaining a summer home on Balboa Island, but started his professional career in Los Angeles working for notable architect Robert D. Farquhar (1872-1967) as a draftsman. Davis established a partnership with Earl T. Heitschmidt and Charles O. Matchum (Heitschmidt, Matchum and Davis) in Los Angeles in 1930, which continued until 1944. He then formed a partnership with architect Paul Haynes, also in Los Angeles, before returning to Orange County in 1956, residing in Corona del Mar, where he formed his final partnership with Everett E. Parks. 96 In 1952, he helped form the Orange County Chapter of the American Institute of Architects, the tenth chapter of the AIA in California, and served as president in 1953. 97 Davis served on the California Board of Architectural Examiners from 1958 to 1963.

Davis concentrated primarily on nonresidential structures, designing commercial buildings, educational facilities, and churches. His most notable projects are the Van Nuys Lodge No. 450 Masonic Temple (1948) on Sherman Way Blvd. in Van Nuys⁹⁸; the St. Cross Episcopal Church (1952) in Hermosa Beach⁹⁹; and the Orange Civic Center (1957), which included a new city hall and police and library buildings for the city of Orange. 100

Davis is best known for his cemetery work. In 1937, he completed a Colonial Revival chapel for the Fairhaven Memorial Park and Mortuary in Santa Ana. 101 From 1940 to 1945, he served as supervising architect for Forest Lawn Memorial Park in Glendale, where his most recognizable building remains the Church of the Recessional, a replica of St. Margaret's Church in Rottingdean, England. 102 In 1948, Davis designed the Colonial Revival Meditation Chapel, a memorial to Utahns who died in World War II, in Memorial Grove Park in Salt Lake City. 103

^{93 &}quot;24 Selected to be Officers in New Army," Santa Ana Register July 17, 1917.

⁹⁴ "Michigan Architectural Students Honored," Michigan Architect and Engineer vol. 3, no. 5 (May 1921): 67.

^{95 &}quot;College of Architecture News," Michigan Architect and Engineer vol 5, no. 8 (August 1923): 105.

⁹⁶ "Davis, Paul Orvan," American Architects Directory, 2nd ed. (New York: R. R. Bowker, 1962), 127.

^{97 &}quot;Orange County Chapter AIA Organized," Architect & Engineer vol. 190, no. 3 (September 1952): 33.

^{98 &}quot;Ground Breaking Planned for New Masonic Temple," Van Nuys News August 2, 1948.

^{99 &}quot;Church Building," Architect & Engineer vol. 188, no. 3 (March 1952): 45.

¹⁰⁰ "Council Given Orange Civic Center Plans," Los Angeles Times May 12, 1957.

¹⁰¹ "Colonial Chapel Finished," Santa Ana Daily Evening Register September 11, 1937.

¹⁰² David Gebhard and Robert Winter, An Architectural Guidebook to Los Angeles (Salt Lake City: Gibbs Smith, 2003): 332.

^{103 &}quot;Meditation Chapel," Salt Lake City Tribune June 27, 1948.

	Fullerton College Historic Distric
--	------------------------------------

Name of Property

Orange County, CA

County and State

From 1954-1955, he was supervising architect for Crestlawn Memorial Park in Riverside. Davis passed away in Los Angeles on June 13, 1986.

Master Landscape Architect Ralph D. Cornell (1890-1972)

A fellow of the American Society of Landscape Architects, Ralph Dalton Cornell was called the "dean of landscape architecture" – the only Southern California landscape architect in continual professional practice through the Great Depression and World War II [Figure 27]. Born in Holdrege, Nebraska, on January 11, 1890, Cornell relocated to Long Beach when his father started a new business venture in 1908, when Cornell was 18. When the family business failed, Cornell enrolled in the more affordable local college, Pomona College, in 1914, then earned an M.L.A. from Harvard in 1917. The prestigious Olmsted Brothers offered Cornell a position, which he turned down in favor of a larger salary (\$30.00 a month) with Hall and Harries in Toronto, Canada. When World War I broke out, Cornell enlisted in the U.S. Army and saw constant action in France and Belgium.

On July 1, 1919, Cornell opened his landscape architecture office in Los Angeles – the first landscape architecture firm in the city. ¹⁰⁴ His first client was his alma mater, Pomona College. From 1919 to 1923, Cornell joined forces with Englishman Theodore Payne (1872-1963), a nurseryman and expert on native California plants, forming Cornell & Payne Landscape Architect and Garden Specialists. The two men developed a long-term management plan to preserve Torrey Pines, now Torrey Pines State Natural Preserve. ¹⁰⁵ From 1924 to 1933, Cornell was invited to partner with established landscape architects Wilber E. Cook Jr. and George D. Hall, who were active in city planning and subdivisions. Collaborations with his two new partners opened up a new area for Cornell, leading to his work on subdivisions in Montebello and Claremont. In addition to Fullerton and Pomona Colleges, he was also the supervising landscape architect for the University of Hawaii until 1941. His on-going work at Pomona College led to his appointment as supervising landscape architect at the University of California, Los Angeles, often cited as one of his crowning achievements. Until his death in 1972, Cornell consulted on the planning and design of the Westwood campus.

When Cook and Hall left to join the Civilian Conservation Corp. in 1933, Cornell was appointed Landscape Architect Consultant in the Federal Relief Administration of Public Works, Housing Division, in 1935. Postwar development offered more opportunities for Cornell, who worked on private homes, housing developments, parks, cemeteries, businesses, luxury hotels, hospitals, educational institutions, and civic landscapes. In 1955, Cornell made Samuel Bridges and Howard Troller partners; Jere Hazlett joined in 1969. The firm completed numerous municipal projects in Los Angeles, including the Music Center, the City Hall East Mall, and the Civil Center Mall (Grand Park). In the 1960s and 1970s, Cornell returned to Fullerton, creating

 ¹⁰⁴ Ralph D. Cornell, Southern California Landscape Architect, Oral History Program, University of California, Los Angeles, 1970. http://digital2.library.ucla.edu/viewFile.do?contentFileId=2384836 (accessed May 25, 2020).
 ¹⁰⁵ Larkin Owens, "Ralph Cornell's Preservation Plan for Torrey Pines," *Eden: Journal of the California Garden & Landscape History Society* vol. 17, no. 4 (Fall 2014): 8-12; Victor A. Walsh, "Preserving 'Nature's Artistry': Torrey Pines during Its Formative Years as a City and State Park," *California History* vol. 85, no. 2 (2008): 44-49.
 ¹⁰⁶ Marie Barnidge-McIntyre, "Ralph Dalton Cornell, FASLA," *Eden: Journal of the California Garden & Landscape History Society* vol. 17, no. 4 (Fall 2014): 3-7.

	Fullerton	College	Historic	District
--	-----------	---------	----------	----------

Orange County, CA

Name of Property

County and State

some of the early landscape design of the California State University, Fullerton central quad, as well as the Engineering and Computer Science Building Complex. 107

A tireless worker, the bulk of Cornell's work was completed in Southern California. His projects in Los Angeles alone made Cornell the single most influential landscape architect to shape Los Angeles. His parks include El Segundo City Park; Doheny State Park; the Beverly Gardens Park, a 22-block strip park in Beverly Hills; and the 1939 master plan for Griffith Park, then the second largest municipal park in the United States. He helped start the California Arboretum Association, the South Coast Botanic Garden, and Descanso Gardens. He also served as the consulting landscape architect for Santa Barbara Botanic Gardens. He developed restoration plans for the historic ground at the Rancho Los Cerritos Adobe, now a National Historic Landmark, in Long Beach.

An excellent photographer and writer, Cornell was an avid promoter of sound design and plant conservation in articles and lectures, generously sharing his prints of plants and flowers. His lectures were so well received that he hosted a radio program called the Chaparral Club for five years. He published numerous articles in newspapers, magazines, and journals, ¹⁰⁹ and his book *Conspicuous California Plants*, *with Notes on their Garden Uses* (1937) is considered one of the great books on native trees and other plants. He was a major influence on several generations of young practitioners, including Thomas D. Church and Ruth Shellhorn.

Building Contractors

John P. Strona, Sr. (1890-1959)

John P. Strona, Sr. constructed the Commerce/Business Education Building, the first building on the Fullerton College campus. Born in Italy on March 16, 1890, Strona emigrated with his family to America in 1903, settling in Newport, Rhode Island. In 1912, he married Rosina Maschio (1892-1929), and the couple had four children, and later married for a second time to Claire Ilena Pentland (1901-1986). After serving in the United States Naval Reserve during World War I, Strona moved his family to 384 East Third Street in Pomona, California. Strona later resided in Chino, but his construction business remained in Pomona during his lifetime.

In the 1920s, he primarily concentrated on constructing homes in Pomona and the surrounding area. His most significant building during this period was the Spanish Colonial Revival Claremont Public Library (1928, razed), designed by the notable Pasadena architectural firm Marston & Marbury. After the stock market crashed in 1929, Strona turned to public works projects funded by the Federal Emergency Administration of Public Works and other

¹⁰⁷ Rincon Consultants, Inc., *California State University, Fullerton Master Plan Update, Draft Environmental Impact Report*, State Clearinghouse No. 2019080575 (Los Angeles: Rincon Consultants, Inc., 2020), 66 (section 4.3). https://masterplan.fullerton.edu/files/Draft EIR.pdf (accessed June 12, 2020).

¹⁰⁸ Ralph D. Cornell, "A Master Plan for Griffith Park," *Parks and Recreation* vol. 24, no. 3 (November 1940): 71-74.

¹⁰⁹ Ralph D. Cornell, "Desert Gardens," *Landscape Architecture* 1961: 178-182; Ralph D. Cornell, "Planting Western Door Yards," *Sunset* vol. 64 (March 1930): 14-17; Ralph D. Cornell, "The Natives Are in Bloom," *Los Angeles Times* May 7, 1967, etc.

Fullerton College Historic District

Name of Property

Orange County, CA

County and State

Depression-era relief programs, constructing highways, freeway tunnels, dams, and railroad underpasses for cities and counties in Southern California. He became well-known for his urban bridges, including the Alamitos Bay Bridge (1932) on Ocean Avenue in Long Beach¹¹⁰; the San Dieguito River Bridge (1941) in San Diego¹¹¹; the Fox Studio Bridge (1944) in Los Angeles¹¹²; the Topanga Canyon Bridge (1944) in the San Fernando Valley¹¹³; the South Gate Bridge (1950) in South Gate¹¹⁴; and the reconstruction and widening of the Zuma Creek Bridge and the Trancas Street Bridge in Malibu in 1938.¹¹⁵ Strona's most significant bridges remain the Gaffey Street Bridge (1935)¹¹⁶ at Highway 101 and the Riverside Drive Bridge (1938), over the Los Angeles River, both in Los Angeles.¹¹⁷ In 2004, the two Streamline Moderne bridges were determined to be eligible for listing in the National Register of Historic Places as part of the Caltrans Historic Bridge Inventory Update.¹¹⁸

In the 1930s, Strona formed a partnership with his son, John P. Strona, Jr., and the construction company was renamed Strona and Son. After the death of his father, John P. Strona, Jr., added his brothers to the business, renaming it the Strona Bros. John P. Strona, Sr. died of cancer on September 18, 1958, in a Pomona rest home and is buried at the Holy Cross Catholic Cemetery in Pomona. 119

Oscar T. Moore (1886-1974)

Oscar Thomas Moore constructed the last building on the Fullerton College campus, The Hive, before World War II started and all construction stopped. Born on June 15, 1886, in Cheyenne, Wyoming, Moore moved with his family to Denver, Colorado, where he married Ora Christena Morrilla (1886-1972) in 1910. Shortly thereafter, he moved to Huntington Beach, California, where he was employed as a carpenter foreman by the Southern California Sugar Company at the Holly Sugar Plant, built in 1911, when more than 30,000 acres of Orange County was planted in sugar beets. He began constructing "spec" homes on lots he purchased in Huntington Beach. 120

¹¹⁰ "Bridge Completed," San Pedro News Pilot September 12, 1932.

^{111 &}quot;New Bridge to Be Built over San Dieguito River," Oceanside Daily Blade-Tribune September 23, 1941

^{112 &}quot;Sewer and Bridge Contract Awarded," Los Angeles Times December 3, 1937.

^{113 &}quot;Sewer and Bridge Contracts Awarded," Los Angeles Times February 17, 1944.

^{114 &}quot;South Gate Bridge Works Starts Today," Los Angeles Times January 23, 1950.

^{115 &}quot;Raised Arrow Strips." California Highways and Public Works August 1938.

¹¹⁶ City of Los Angeles Monumental Bridges 1900-1950: Historic Context and Evaluation Guidelines, Appendix B (Davis: JRP Historical Consulting, 2004): 9. https://dot.ca.gov/-/media/dot-media/programs/environmental-analysis/documents/la-bridges-app-b-2004-a11y.pdf (accessed May 1, 2020).

¹¹⁷ The Los Angeles Drive Bridge (Bridge #53-1298): Written Historical and Descriptive Data, Field Records, Index to Photographs, Photographs, HAER Like No. CA-1298 (Los Angeles: California Department of Transportation, 2015). https://eng.lacity.org/sites/g/files/wph726/f/Riverside%20Dr%20at%20Zoo%20Dr%20HAER%20-%20Combined.pdf (accessed May 1, 2020).

¹¹⁸ Andrew Hope, *Caltrans Statewide Historic Bridge Inventory Update Survey and Evaluation of Common Bridge Types* (Sacramento: California Dept. of Transportation, 2004): 9. https://dot.ca.gov/-/media/dot-media/programs/environmental-analysis/documents/f0004338-common-bridge-types-2004-a11y.pdf (accessed May 1, 2020).

¹¹⁹ "Pomona Builder Dies," San Bernardino Sun September 20, 1959.

¹²⁰ "March of Progress is Noted in Plans for Addition of More Dwellings," *Santa Ana Daily Evening Register* February 27, 1925.

Fullerton College Historic District	
Name of Property	

Orange County, CA
County and State

Around 1918, Moore moved to Santa Ana, establishing a small general contracting business from his home at 949 West Highland Street until his retirement in the 1940s. Moore – who used the business slogan "A Builder Who Builds to Your Satisfaction" – erected several residences for prominent Santa Ana residents, including homes for physician Samuel A. Marsden (122 W. 18th Street) in 1922; Roscoe Wilson, president of the Santa Ana Preserving Company (305 E. Washington St.), in 1922; and attorney Samuel M. Davis (2432 Riverside Dr.) in 1931. He also constructed a number of school buildings, most notably the Woodrow Wilson Elementary School in Santa Ana (1317 N. Baker St., 1931), designed by Allison and Allison, and razed in 1971, as it did not meet earthquake standards. Throughout the 1920s and 1930s, Moore was frequently listed in the "Building Permits" section of the *Santa Ana Register* for receiving contracts to erect building additions, modernize storefronts, and construct public and private garages. 122

Although an active general contractor, Moore's prominence in the Santa Ana and Orange County construction industry came from his professional association work. In 1924, he helped to organize the Orange County Builders' Exchange, and he was elected president in 1925, often representing the county at local and regional events and conferences,. Following the 1933 Long Beach earthquake, Moore was appointed building inspector by the California State Division of Architecture, responsible for surveying damaged schools and other public buildings. In 1937, he served on an advisory committee to obtain apprenticeship funds for Santa Ana through a United States Department of Interior program. Moore passed away on June 22, 1974, at the age of 88, and is buried in Fairhaven Memorial Park in Santa Ana.

D. and M. Tile Company

The D. and M. Tile Company – also written as D. & M. Tile Company – was a small but influential manufacturer that produced distinctive tiles from 1928 to 1939. The company was founded by ceramist John Luther Davies (1881-1939, known as Jack, and salesman John H. McDonald.

John Davies was born in Cefn Mawr, Denbighshire, Wales, in 1881, the second of eight children born to Benjamin and Mary J. Davies [Figure 28]. He was most likely trained as a ceramic artist while working for Doulton & Company in London. In 1911, he immigrated to the United States, working on Staten Island in New York before moving to Kansas City, Missouri, where he was employed as a ceramist at the National Terra Cotta Works. He married Ethel Maria Coe (1880-1963), a fellow British expatriate, and the couple had two children: Gladys Jane in 1915, and Benjamin in 1918. By this time, Davies had moved to Spokane, Washington, where he worked as a superintendent at the Washington Brick and Sewer Pipe Company. Within a few years, the family had moved to Los Angeles, California, where Davies would be employed as

¹²¹ "Bids on Hoover and Wilson School are \$18,902 under Cost Estimate of Designer," *Santa Ana Register* January 29, 1930.

¹²² "Building Permits," *Santa Ana Register* December 30, 1921, June 29, 1928, September 7, 1928, November 18, 1931, October 2, 1933, December 28, 1936, March 4, 1937, etc.

¹²³ "Install Moore as Builders' Exchange Head," Santa Ana Daily Evening Register May 6, 1925.

¹²⁴ "Location of School Shop is Changed," Santa Ana Daily Evening Register October 24, 1934.

^{125 &}quot;Group Acts to Obtain U.S. Funds," Santa Ana Register August 31, 1937.

Fullerton College Historic Distri	C	t
-----------------------------------	---	---

Name of Property

Orange County, CA

County and State

superintendent at Pacific Clay Products for five years. While at the six-acre Pacific plant in Lincoln Heights, near downtown Los Angeles, Davies was allowed to experiment with different glazes in his spare time. After meeting company salesman John H. McDonald, the two men decided to form their own tile company. ¹²⁶ Davies became a naturalized citizen in 1933.

D. and M. Tile appears first in the 1929 *City of Los Angeles Directory* at 707 Antonio Street (the location no longer exists), advertising its hand-made decorative tile in Spanish, Moorish, and Tunisian designs. The company also specialized in tile tops for iron tables and had contracts with local furniture companies. Despite the Depression, D. and M. Tile added a second location at 425 North Western Avenue. Some of the company's more notable installations include the Santa Barbara Biltmore Hotel, the Fox Theatre in Riverside, the Mission Inn in Riverside, Balboa Park in San Diego, and Grace Line ocean liners the *Santa Paula* and *Santa Rosa*. D. and M. Tile appeared to be quite successful but closed its doors in 1939, when Davies passed away of kidney disease at the age of 57. Harry Hicks, the owner of the Hispano Moresque Company, purchased most of the fixed assets of D. and M Tile, including kilns, chemicals, and tile stock.

D. and M. workers produced the tiles using a silk-screened method where an outline is created on the surface of the tile and then glazes applied through a silk screening. The result was "colorful, yet translucent, glazes that resemble watercolors". 128

¹²⁶ California Heritage Museum, *California Tile: The Golden Era, 1910-1940: Acme to Handcraft* (Atglen, PA: Schiffer Publishing, 2004): 164-181.

¹²⁷ "Death: Davies, John L.," Los Angeles Times January 15, 1939.

¹²⁸ Lisa F. Taft, "Searching for D. & M. Tile," *Tile Heritage: A Review of American Tile History* vol. 4, no. 2 (Winter 1998-1999): 30.

Fullerton College Historic District	
Name of Property	

Orange County, CA
County and State

9. Major Bibliographical References

Bibliography (Cite the books, articles, and other sources used in preparing this form.)

Application for Examination by Mr. Harry K. Vaughn to Practice Architecture in the State of California, April 14, 1922. Letter from C. W. Cook, University of Southern California, Los Angeles, to California State Board of Architecture, April 18, 1921. Copy on file, Fullerton Public Library, Local History Room.

"Architects Hold Luncheon Here." Santa Ana Register. March 24, 1942.

"Architects Talk on Public Service." Santa Ana Register. November 27, 1940.

Armor, Samuel. "James C. Sheppard." *History of Orange County, California with Biographical Sketches of the Leading Men and Women of the County Who Have Been Identified with Its Earliest Growth and Development from the Early Days to the Present.* Los Angeles: Historic Record Company, 1921: 467-468.

"Arsonist Burn Negro Beach Club." Santa Ana Register. January 21, 1926.

Barnidge-McIntyre, Marie. "Ralph Dalton Cornell, FASLA." *Eden: Journal of the California Garden & Landscape History Society* vol. 17, no. 4 (Fall 2014): 3-7.

"Bids on Hoover and Wilson School are \$18,902 under Cost Estimate of Designer." *Santa Ana Register*. January 29, 1930.

Bishop, Marjorie. "The History of the Junior College." *The Pleiades Annual*. Fullerton: Fullerton Union High School. 1914: 55-56.

"Board Buys 14.54 Acres for College." Santa Ana Daily Evening Register. May 31, 1934.

"Bookstore Moved to College Campus." Fullerton JR College Weekly Torch. September 20, 1940.

Boyce, William T. "Dean W. T. Boyce Writes Open Letter." Fullerton JR College Weekly Torch. February 4, 1938.

"Bridge Completed." San Pedro News Pilot. September 12, 1952.

"Building Permits." Santa Ana Register. December 30, 1921, June 29, 1928, September 7, 1928, November 18, 1931, October 2, 1933, December 28, 1936, March 4, 1937.

"Building Work Pushed on Fullerton School." Los Angeles Times. September 4, 1939.

California Heritage Museum. *California Tile: The Golden Era, 1910-1940: Acme to Handcraft*. Atglen, PA: Schiffer Publishing, 2004.

"Campus Has Buildings with No Trimmings." Fullerton JR College Weekly Torch. February 28, 1941.

Fullerton College Historic District

Orange County, CA
County and State

Name of Property

"Ceramic Design Chosen for Hive." Fullerton JR College Weekly Torch. May 16, 1941.

City of Los Angeles Monumental Bridges 1900-1950: Historic Context and Evaluation Guidelines, Appendix B. Davis: JRP Historical Consulting, 2004. https://dot.ca.gov/-/media/dot-media/programs/environmental-analysis/documents/la-bridges-app-b-2004-a11y.pdf (accessed May 1, 2020).

"Clings to Buoy 2 Hours after Accident: Harry Vaughn, Champion Oarsman of Southern California Nearly Drowned." San Diego Union and Daily Bee. August 8, 1907.

"College Bank Considered Finest Course in Nation." Fullerton JR College Weekly Torch. February 17, 1939.

"College of Architecture News." *Michigan Architect and Engineer* vol. 5, no. 8 (August 1923): 67.

"College Work Starts Jan. 13." Santa Ana Register. January 9, 1937.

"Colonial Chapel Finished." Santa Ana Daily Evening Register September 11, 1937.

"Construction Work Starts Jan. 13." Santa Ana Register. January 7, 1937.

Cornell, Ralph D. "A Master Plan for Griffith Park." *Parks and Recreation* vol. 24, no. 3 (November 1940): 71-74.

______. Southern California Landscape Architect, Oral History Program, University of California, Los Angeles, 1970.

http://digital2.library.ucla.edu/viewFile.do?contentFileId=2384836 (accessed May 25, 2020).

Cornell, Ralph D., and Harry K. Vaughn. "Fullerton District Junior College." *California Arts & Architecture* November 1936: 38.

"Cornerstone Ceremony is Held by College Students; Building Ready Next Fall." *Santa Ana Daily Evening Register*. March 13, 1936.

"Council Given Orange Civic Center Plans." Los Angeles Times. May 12, 1957.

Davis, Paul O. Application for Membership, American Institute of Architects, 1923. Copy on file, Fullerton Public Library, Local History Room.

"Davis, Paul Orvan." American Architects Directory. 2nd ed. New York: R. R. Bowker, 1962.

"Death, Davies, John L." Los Angeles Times. January 15, 1939.

"First Building at New Junior College Viewed." Fullerton News Tribune. March 25, 1936.

"Five Student Council Men Do Not Return This Year," *The Michigan Daily*. October 5, 1917. https://digital.bentley.umich.edu/midaily/mdp.39015094733675/29 (accessed May 5,2020).

"F.J.C. Now Has Arts Building." Santa Ana Register April 16, 1941.

"For the Rowing Championship of South." San Francisco Call. November 16, 1906.

Fullerton College Historic District

Orange County, CA
County and State

Name of Property

"Fullerton College Bank Only One of Kind in U.S." *Fullerton JR College Weekly Torch*. February 12, 1937.

"Fullerton Junior College Completes \$156,000 Unit." Los Angeles Times. February 6, 1938.

Fullerton Junior College. *Schedule of Classes Fall 1942*. Fullerton, CA: Fullerton Junior College, 1942.

"Gates to Swing Wide at Weekly Dance in Jaycee Lounge." Fullerton JR College Weekly Torch. February 24, 1939.

Gebhard, David, and Robert Winter. *An Architectural Guidebook to Los Angeles*. Salt Lake City: Gibbs-Smith, 2003.

"Ground Breaking Planned for New Masonic Temple." Van Nuys News. August 2, 1948.

"Group Acts to Obtain U.S. Funds." Santa Ana Register. August 31, 1937.

"Ground to be Broken on Campus Tomorrow." Los Angeles Times. March 11, 1936.

"Harry K. Vaugh [Advertisement]." Fullerton Daily News Tribune. 50th Anniversary Issue. 1941.

"High School Left for New Classroom." Fullerton JR College Weekly Torch. September 25, 1936.

"The Hive' Grows from Dream to Reality Daily." Fullerton JR College Weekly Torch. March 21, 1941.

"The Hive' Selected as New Building Name." Fullerton JR College Weekly Torch. November 29, 1940.

"H. K. Vaughn Dies: Architect." San Diego Union. April 22, 1962.

Hope, Andrew, *Caltrans Statewide Historic Bridge Inventory Update Survey and Evaluation of Common Bridge Types*. Sacramento: California Dept. of Transportation, 2004. https://dot.ca.gov/-/media/dot-media/programs/environmental-analysis/documents/f0004338-common-bridge-types-2004-a11y.pdf (accessed May 1, 2020).

"Industrial Arts Building Done; Classes Move In." Fullerton JR College Weekly Torch. April 18, 1941.

"Install Moore as Builders' Exchange Head." Santa Ana Daily Evening Register. May 6, 1925.

"Japanese Club." Fullerton JR College Weekly Torch. October 4, 1940.

"Japanese Friends Write of Life." Fullerton JR College Weekly Torch. November 25, 1942.

"A Japanese Garden" Fullerton JR College Weekly Torch. April 10, 1942.

"Japanese Students Building Tea Garden." Fullerton JR College Weekly Torch. May 29, 1940.

Fullerton College Historic District

Orange County, CA
County and State

Name of Property

"Jaycee 'Bull Ring' Death K-O Punch as New Lounges Opened." *Fullerton JR College Weekly Torch*. March 11, 1938.

"Jayceeites Finally See Dream Shape Up; Lounges to be Equipped with Radios." *Fullerton JR College Weekly Torch*. February 24, 1939.

Jepson, Chris. "The Rise and Fiery Fall of the Pacific Beach Club." *Orange Countiana: A Journal of Local History* vol. 7 (2011): 33-48.

"Junior College Campus Dedicated at Ceremony." Fullerton News Tribune. March 12, 1936.

Letter from Executive Secretary, American Institute of Architects, to Harry K. Vaughn, February 7, 1928. Copy on file, Fullerton Public Library, Local History Room.

Letter from Harry K. Vaughn to Frank Cronin, Executive Secretary, State Board of Architectural Examiners, August 17, 1958. Copy on file, Fullerton Public Library, Local History Room.

"Libraries = Cultural Icons," *American Libraries* vol. 37, no. 4 (April 2006): 32. https://searchebscohost-com.lib-proxy.fullerton.edu/login.aspx?direct-true&db=llf&AN=502980510&site=ehost-live&scope=site">https://searchebscohost-com.lib-proxy.fullerton.edu/login.aspx?direct-true&db=llf&AN=502980510&site=ehost-live&scope=site">https://searchebscohost-com.lib-proxy.fullerton.edu/login.aspx?direct-true&db=llf&AN=502980510&site=ehost-live&scope=site">https://searchebscohost-com.lib-proxy.fullerton.edu/login.aspx?direct-true&db=llf&AN=502980510&site=ehost-live&scope=site">https://searchebscohost-com.lib-proxy.fullerton.edu/login.aspx?direct-true&db=llf&AN=502980510&site=ehost-live&scope=site">https://searchebscohost-com.lib-proxy.fullerton.edu/login.aspx?direct-true&db=llf&AN=502980510&site=ehost-live&scope=site">https://searchebscohost-com.lib-proxy.fullerton.edu/login.aspx?direct-true&db=llf&AN=502980510&site=ehost-live&scope=site">https://searchebscohost-com.lib-proxy.fullerton.edu/login.aspx?direct-true&db=llf&AN=502980510&site=ehost-live&scope=site">https://searchebscohost-com.lib-proxy.fullerton.edu/login.aspx?direct-true&db=llf&AN=502980510&site=ehost-live&scope=site">https://searchebscohost-com.lib-proxy.fullerton.edu/login.aspx?direct-true&db=llf&AN=502980510&site=ehost-live&scope=site">https://searchebscohost-live&scope=site=ehost-live

"Licenses Granted to Architects." The Architect and Engineer vol. 64, no. 3 (June 1921): 112.

"Library to be Named for Ex-College Head." Los Angeles Times. November 15, 1942.

"Local College is Recognized: Noted College Educators Approve High Courses Now Offered at Fullerton High." *Fullerton News Tribune*. December 13, 1931.

"Local Woman Leads," *Holly Leaves* September 7, 1918: 24. https://www.google.com/books/edition/Hollywood/MtRRAAAAYAAJ?hl=en&gbpv=1&dq=%2 2miss+helen+allingham%22+holly+leaves&pg=PT52&printsec=frontcover (accessed June 4, 2020).

"Location of School Shop Is Changed." Santa Ana Daily Evening Register. October 24, 1934.

The Los Angeles Drive Bridge (Bridge #53-1298): Written Historical and Descriptive Data, Field Records, Index to Photographs, Photographs, HAER Like No. CA-1298. Los Angeles: California Department of Transportation, 2015. https://eng.lacity.org/sites/g/files/wph726/f/Riverside%20Dr%20at%20Zoo%20Dr%20HAER%2

<u>0-%20Combined.pdf</u> (accessed May 1, 2020).Maddy, Gordon. *Heads Vases, Etc.: The Artistry of Betty Lou Nichols*. Atglen, PA: Schiffer

Books, 2001.

"Man Who Designed City Buildings Dies." Fullerton Daily News Tribune. April 23, 1962.

"March of Progress is Noted in Plans for Addition to More Dwellings." *Santa Ana Daily Evening Register*. February 27, 1925.

Measure J Community Progress Report 2018/19. Anaheim, CA: North Orange County Community College District, 2020. On file, Fullerton Public Library, Local History Room.

Fullerton College Historic District

Name of Property

"Meditation Chapel." Salt Lake City Tribune. June 27, 1948.

Orange County, CA
County and State

- "Michigan Architectural Students Honored." *Michigan Architect and Engineer* vol.3, no. 5 (May 1921): 67.
- "Mill and Cabinet Class Work Under Factory Conditions." *Fullerton JR College Weekly Torch*. February 24, 1939.
- "Money Granted for Second New Jaycee Building." *Fullerton JR College Weekly Torch*. October 30, 1936.
- "More Japs Moved from Coast Area." Fullerton JR College Weekly Torch. April 1, 1942.
- "National Youth Administration to Issue Jobs to Two Hundred Needy Fullerton College Students." *Fullerton JR College Weekly Torch*. September 25, 1939.
- "New Architects Appointed for Fullerton JC." Los Angeles Times. October 21, 1965.
- "New Bridge to be Built over San Dieguito River." *Oceanside Daily Blade-Tribune*. September 23, 1941.
- "New Equipment Makes FJC Tech Trades Supreme." Fullerton JR College Weekly Torch. November 10, 1938.
- "New Fullerton Junior College Rises on Walnut Grove." Los Angeles Times January 22, 1939.
- "New Fullerton School Opened to Inspection." Santa Ana Daily Evening Register. October 27, 1936.
- "New Jaycee Building Open to Public Inspection; Hold Open House Here Oct. 26 as First Campus Unit is Dedicated." *Fullerton JR College Weekly Torch*. October 23, 1936.
- "Next Junior College Expansion Move Is for Student Union." La Habra Star. November 8, 1940.
- "Nineteen States Represented in Student Body." Fullerton JR College Weekly Torch. October 17, 1941.
- "No Funds for Student Union." Fullerton JR College Weekly Torch. December 2, 1938.
- "NYA Student Aid Increase Refused." Fullerton JR College Weekly Torch. February 17, 1939.
- "Oarsman Crashes into Row Boats; Escapes by Miracle when Frail Shell Collides with Heavier Craft." San Diego Union and Daily Bee. May 13, 1908.
- Oestreich, Diane. *The History of Fullerton Union High School 1893-2011*. St. Louis: Reedy Press, 2011.
- "Officers Named to Rowing Club." San Diego Union and Daily Bee. May 13, 1908.
- "An Open Letter [Editorial]..." Fullerton JR College Weekly Torch. February 4, 1938.
- "\$1,000,000 Beach Club Will be Built on Orange County Shore Near Newport." *Santa Ana Daily Evening Register*. March 25, 1927.

Fullerton College Historic District

Name of Property

Orange County, CA
County and State

- "Orange Athlete Doing Big Things." Santa Ana Register. March 15, 1913.
- "Orange County Chapter AIA Organized." *Architect & Engineer* vol. 190, no. 3 (September 1952): 3.
- "Outline Plan for Buildings on J.C. Tract." Santa Ana Daily Evening Register. September 12, 1935.
- "Outright Purchase of Student Hive Equipment Saves Money." Fullerton JR College Weekly Torch. March 14, 1941.

Owens, Larkin. "Ralph Cornell's Preservation Plan for Torrey Pines." *Eden: Journal of the California Garden & Landscape History Society* vol. 17, no. 4 (Fall 2014): 8-12.

PA146, Harry Vaughn Architecture Photograph Album, ca 1920s. On file, San Diego History Center.

- "Parks Discussed at Kiwanis Meeting." Santa Ana Register. April 6, 1926.
- "Personal." The Architect and Engineer vol. 77, no. 1 (April 1924): 119.
- "Plans Formulated for New Building." Fullerton JR College Weekly Torch. February 17, 1939.

Plummer, Louis E. *Fullerton Union High School and Fullerton Junior College 1893-1944*. Fullerton: Fullerton Union High School and Junior College, 1949.

- "Plummer Still Recovering." Fullerton JR College Weekly Torch. March 25, 1938.
- "Pomona Builder Dies." San Bernardino Sun. September 20, 1959.

Pritchard, Robert L. "Orange County during the Depressed Thirties: A Study in Twentieth-Century California Local History." *Historical Society of Southern California Quarterly* vol. 50, no. 2 (June 1968): 194.

- "Progress of New Buildings Defined as Interest in New Construction Wanes before Hornet's Football Spirit." *Fullerton JR College Weekly Torch*. October 6, 1939.
- "Public Notice." La Habra Star. March 14, 1941.
- "Purposes of New Lounges Defined for Collegians." Fullerton JR College Weekly Torch. February 18, 1938.
- "Raised Arrow Strips." California Highways and Public Works. August 1938.
- "Record of JC Business Education Department Shows High Job Mark." *Fullerton JR College Weekly Torch*. February 21, 1941.

Rincon Consultants, Inc. *California State University, Fullerton Master Plan Update, Draft Environmental Impact Report*. State Clearinghouse No. 2019080575. Los Angeles: Rincon Consultants, Inc., 2020. (https://masterplan.fullerton.edu/files/Draft_EIR.pdf (accessed June 12, 2020).

Fullerton College Historic District

Orange County, CA
County and State

Name of Property

Rollins, Marston. "Choosing an Architecture for a City." *California Southland* December 1919-January 1920: 7-8.

"San Diego Athletes Make Best Showing; Win all Events with Exception of Four." San Diego Union and Daily Bee. September 3, 1907.

Schaelchin, Patricia A. *The Little Clubhouse on Steamship Wharf: San Diego Rowing Club 1888-1963*. Leucadia, CA: Rand Editions, 1984.

"Sewer and Bridge Contract Awarded." Los Angeles Times. December 3, 1937, February 17, 1944.

Seymour, Joey. "The History of the Resilient San Diego Rowing Club." *Journal of San Diego History* vol. 57, no. 1-2 (Winter/Spring 2011): 1-24. http://sandiegohistory.org/journal/v57-1/v57-1seymour.pdf (accessed June 4, 2020).

Short, C. W., and R. Stanley Brown, *Public Buildings: A Survey of Architecture of Projects Constructed by Federal and Other Governmental Bodies Between the Year 1933 and 1939 with the Assistance of the Public Works Administration*. Washington, D.C.: Government Printing Office, 1939:268-269. https://archive.org/details/publicbuildingss00unitrich (accessed June 10, 2020).

"South Gate Bridge Works Starts Today." Los Angeles Times. January 23, 1950.

"Student Crowds Witness Historic Sealing of New College Archives." *Fullerton District Junior College Weekly Torch*. March 20, 1936.

"Student Lockers Add Prestige to FJC." Fullerton JR College Weekly Torch. February 17, 1939.

"Student Union Building Addition Proposed." Fullerton JR College Weekly Torch. October 18, 1940.

Taft, Lisa F. "Searching for D. & M. Tile." *Tile Heritage: A Review of American Tile History* vol. 4, no. 2 (Winter 1998-1999): 24-33.

"Three Buildings Complete in Huge Campus Program." Los Angeles Times January 22, 1939.

"To Dedicate Student Building." Fullerton JR College Weekly Torch. April 19, 1940.

Toprtolano, Jim. "A Century of Colleges in OC." Orange County Tribune. June 19, 2020.

"Trustees Award Contract for 'The Hive." Fullerton JR College Weekly Torch. February 21, 1941.

"\$12,193 on PWA Funds Granted." Santa Ana Register. July 26, 1938.

"24 Selected to be Officers in New Army." Santa Ana Register. July 17, 1917.

"\$29,980 Deal Completed by School Board." Santa Ana Daily Evening Register. August 31, 1934.

"200 Cottages Will Be Built at Coast Club." Santa Ana Register. April 7, 1927.

Fullerton College Historic District	Orange County, CA
Name of Property Utility Tunnels Map: Junior College Plot Plan of the Fullerton U Orange County, including Plan and Detail of Grading, Sidewalk and Planting, 1934. Fullerton: Fullerton Junior College, 1934. O Local History Room.	s, Walls, Sprinkling Systems,
Vaughan, Harry K. "Fullerton College: A School Plan Designed Efficiency." <i>The Architect and Engineer</i> vol. 130, no. 2 (July 193	•
Fullerton Junior College, 1934-1940. Plans and blueprints on file Archives.	
"Victorious Oarsmen Will be Awarded Honors When They Meet San Diego Union and Daily Bee. December 17, 1916.	t at Club for Coronation Day."
Walsh, Victor A. "Preserving 'Nature's Artistry': Torrey Pines d City and State Park." <i>California History</i> vol. 85, no. 2 (2008): 44	Č
"Wedding is Announced of the Daughter of Tustin Pioneer." <i>San</i> June 25, 1924.	nta Ana Daily Evening Register.
Winter, Carl G. <i>History of the Junior College Movement in Calif</i> . Education Release No. 20. Sacramento: Calif. State Dept. of Edu. https://files.eric.ed.gov/fulltext/ED346902.pdf (accessed May 10	ication, 1964.
"Woodwork Classes to Construct Hive Features." <i>Fullerton JR C</i> 1941.	College Weekly Torch. April 18,
"Work Started on College Building." Santa Ana Daily Evening N	Vews. January 4, 1936.
Yearbook: Los Angeles Architectural Club, Second Exhibition. L Architectural Club, 1911.	os Angeles: Los Angeles
Ziebell, Bob. Fullerton: A Pictorial History. Virginia Beach, VA	.: Donning Company, 2002.
Previous documentation on file (NPS): preliminary determination of individual listing (36 CFR previously listed in the National Register previously determined eligible by the National Register designated a National Historic Landmark recorded by Historic American Buildings Survey # recorded by Historic American Engineering Record # recorded by Historic American Landscape Survey #	·

Fullerton College Historic District	Orange County, CA
Name of Property	County and State
Primary location of additional data:	
State Historic Preservation Office	
Other State agency	
X_Federal agency	
X_ Local government	
<u>X</u> University	
X_Other	
Name of repository: National Archives, College Park, Maryland; F Library Archives; Fullerton Public Library; UCLA Charles E. You Special Collections; AIA Archives; San Diego History Center	_
Historic Resources Survey Number (if assigned):	
10. Geographical Data	
Acreage of Property 7.84 acres	

Use either the UTM system or latitude/longitude coordinates

Latitude/Longitude Coordinates

Datum if other than WGS84:

(enter coordinates to 6 decimal places)

1. Latitude: 33.875986 Longitude: -117.919066

2. Latitude: 33.876219 Longitude: -117.917942

3. Latitude: 33.874114 Longitude: -117.917319

4. Latitude: 33.874114 Longitude: -117.919013

United States Department of the Interior	
National Park Service / National Register	of Historic Places Registration Form
NPS Form 10-900	OMB Control No. 1024-0018

Fullerton College Historic District	
Name of Proporty	

Orange County, CA	
County and State	

Verbal Boundary Description (Describe the boundaries of the property.)

The south boundary of the 7.84-acre District is located south of Administration and Social Science (100) Building and the College Center (200) Building, traversing along Chapman Avenue; the west boundary of the District is located west of the Commerce/Business Education (300) Building and the Applied Arts/Humanities (500) Building, traversing along a campus walkway; the east boundary of the District is located east of Technical Trades (600) Building, the South Sciences (400) Building and the College Center (200) Building, traversing along campus walkways; and north boundary of the District is located north of the Locker Room, Student Union, and The Hive (840) Building.

Boundary Justification (Explain why the boundaries were selected.)

The boundary encompasses the core area of the original campus plan of Fullerton Junior College (now Fullerton College), created in 1936, which includes the four buildings designed by Harry K. Vaughn.

11. Form Prepared By		
name/title: <u>Debora Richey</u>		
organization:Fullerton Heritage		
street & number: 1233 Luanne Aver	nue	
city or town: Fullerton	state: CA	zip code: 92832
e-maildrichey@fullerton.edu		
telephone: (714) 525-6411		
date: August 2022		

Additional Documentation

Submit the following items with the completed form:

- Maps: A USGS map or equivalent (7.5 or 15 minute series) indicating the property's location.
- **Sketch map** for historic districts and properties having large acreage or numerous resources. Key all photographs to this map.
- Additional items: (Check with the SHPO, TPO, or FPO for any additional items.)

Fullerton College Historic District

Name of Property

Orange County, CA
County and State

Photographs

Submit clear and descriptive photographs. The size of each image must be 1600x1200 pixels (minimum), 3000x2000 preferred, at 300 ppi (pixels per inch) or larger. Key all photographs to the sketch map. Each photograph must be numbered and that number must correspond to the photograph number on the photo log. For simplicity, the name of the photographer, photo date, etc. may be listed once on the photograph log and doesn't need to be labeled on every photograph.

Photo Log

Description of Photograph(s) and number, include description of view indicating direction of camera:

Name of Property: Fullerton College Historic District

City or Vicinity: Fullerton

County: Orange State: CA

Photographer: Bob Linnell, Fullerton Heritage

Date Photographed: February-July, 2020 and July-August, 2022

Description of Photograph(s) and number, include description of view indicating direction of camera:

1 of 82: East elevation of the Commerce Building; camera facing west

2 of 82: Portal façade on east side of the Commerce Building; camera facing west

3 of 82: Close-up of eight-sided cupola at ridgeline of the Commerce Building's roof; camera facing west

4 of 82: Partial east elevation of the Commerce Building at northern end; camera facing west

5 of 82: Staircase at south end of the Commerce Building; camera facing northwest

6 of 82: South elevation of the Commerce Building; camera facing northeast

7 of 82: Entry on south side of the Commerce Building; camera facing north

8 of 82: Second-story entry doors on the south side of the Commerce Building; camera facing north

Orange County, CA
County and State

- 9 of 82: Partial north elevation of the Commerce Building, eastern portion; camera facing south
- 10 of 82: Partial north elevation of the Commerce Building, western portion; camera facing south
- 11 of 82: West elevation of the Commerce Building; camera facing southeast
- 12 of 82: Portal façade on west side of the Commerce Building; camera facing east
- 13 of 82: Interior north-south hallway of the Commerce Building; camera facing north
- 14 of 82: Inlay bas relief tile on the interior west wall above staircase of the Commerce Building; camera facing west
- 15 of 82: Partial north elevation of the Administration Building, eastern portion; camera facing southwest
- 16 of 82: Partial north elevation of the Administration Building, central portion; camera facing southeast
- 17 of 82: Portal façade on the north side of the Administration Building; camera facing south
- 18 of 82: Close-up of four-sided cupola at ridgeline of the Administration Building's roof; camera facing southwest
- 19 of 82: Hardscape features on the north side of the Administration Building; camera facing west
- 20 of 82: Stairway to second story on the north side of the Administration Building; camera facing east
- 21 of 82: Partial north elevation of the Administration Building, western portion; camera facing south
- 22 of 82: West elevation of the Administration Building; camera facing southeast
- 23 of 82: Partial west elevation of the Administration Building; central portion, camera facing east
- 24 of 82: Partial west elevation of the Administration Building; second-story entrance at connecting bridge, camera facing east
- 25 of 82: East elevation of the Administration Building; camera facing west

Orange County, CA
County and State

- 26 of 82: Close-up of entrance on east wall of the Administration Building; camera facing west
- 27 of 82: South elevation of the Administration Building; camera facing north
- 28 of 82: Partial south elevation of the Administration Building, western portion; camera facing north
- 29 of 82: Close-up of western portion of the Administration Building; camera facing north
- 30 of 82: Partial south elevation of the Administration Building, middle portion showing later additions in front of original building; camera facing north
- 31 of 82: Close-up of upper tower element of the Administration Building; camera facing northwest
- 32 of 82: Partial south elevation of the Administration Building, middle portion showing original façade that is hidden by later additions; camera facing northwest from inside building
- 33 of 82: Original tile floor at the main entry of the Administration Building; camera facing south
- 34 of 82: North-south hallway on the first floor of the Administration Building; camera facing north
- 35 of 82: Original water fountain in north-south hallway of the Administration Building; camera facing east
- 36 of 82: Original ceiling detail in the north-south hallway of the Administration Building; camera facing upward and south
- 37 of 82: Second-story interior hallway along the south side of the Administration Building; camera facing west
- 38 of 82: Typical classroom on the second story of the Administration Building; camera facing northwest
- 39 of 82: West elevation of the Technical Trades Building; camera facing southeast
- 40 of 82: West elevation of the Technical Trades Building; camera facing northeast
- 41 of 82: Portal façade on the west side of the Technical Trades Building; camera facing east

Orange County, CA
County and State

- 42 of 82: Close-up of window element on the west side of the Technical Trades Building; at the south end, camera facing east
- 43 of 82: North elevation of the Technical Trades Building; camera facing south
- 44 of 82: Partial north elevation of the Technical Trades Building, close-up of entrance; camera facing south
- 45 of 82: Partial north elevation of the Technical Trades Building, east end, showing later one-story brick addition; camera facing south
- 46 of 82: South elevation of the Technical Trades Building; camera facing northeast
- 47 of 82: Partial south elevation of the Technical Trades Building; close-up of entrance, camera facing north
- 48 of 82: Partial east elevation of the Technical Trades Building; camera facing southwest
- 49 of 82: Partial east elevation of the Technical Trades Building; camera facing northwest
- 50 of 82: Portal façade on the east side of the Technical Trades Building; camera facing west
- 51 of 82: Interior hallway of the Technical Trades Building; camera facing west
- 52 of 82: Partial north elevation of the Locker Room and Student Union Building; eastern portion, camera facing south
- 53 of 82: Partial north elevation of the Locker Room and Student Union Building, central portion; camera facing south
- 54 of 82: Partial north elevation of the Locker Room and Student Union Building, western portion; camera facing south
- 55 of 82: Partial west elevation of the Locker Room and Student Union Building, southern portion; camera facing southeast
- 56 of 82: Partial west elevation of the Locker Room and Student Union Building, northern portion; camera facing northeast
- 57 of 82: Partial south elevation of the Locker Room and Student Union Building, western portion; camera facing northeast
- 58 of 82: East elevation of the Locker Room and Student Union Building; camera facing northwest

Orange County, CA
County and State

- 59 of 82: Partial east elevation of the Locker Room and Student Union Building, northern portion; camera facing west
- 60 of 82: Partial south elevation of the Locker Room and Student Union Building, eastern portion; camera facing northwest
- 61 of 82: East side of outdoor patio area of the Locker Room and Student Union Building; camera facing east
- 62 of 82: Northeast side of outdoor Patio area of the Locker Room and Student Union Building; camera facing northeast
- 63 of 82: North side of the outdoor Patio area of the Locker Room and Student Union Building; camera facing north
- 64 of 82: North side of the outdoor Patio area of the Locker Room and Student Union Building; close-up of canopy with concrete columns, camera facing northwest
- 65 of 82: West side of the outdoor Patio area of the Locker Room and Student Union Building; showing later modifications and additions to this side of building, camera facing west
- 66 of 82: Mailboxes in the Mail Room of the Locker Room and Student Union Building; camera facing south
- 67 of 82: Fullerton College Quad; camera facing south from the second floor of the Library and Learning Center Building
- 68 of 82: Fullerton College Quad; camera facing north from bridge structure
- 69 of 82: South elevation of the Library and Learning Resource Center Building; camera facing north
- 70 of 82: Staircase to second floor of the Library and Learning Resource Center Building; camera facing north
- 71 of 82: First floor reference area of the Library and Learning Resource Center Building; camera facing northeast
- 72 of 82: Second floor study table area of the Library and Resource Learning Center Building; camera facing southeast
- 73 of 82: Partial north elevation of the College Center Building; camera facing south
- 74 of 82: Interior of the first floor of the College Center Building; camera facing southeast

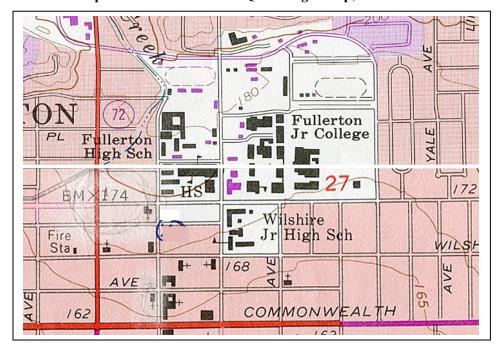
Fullerton College Historic District

Name of Property

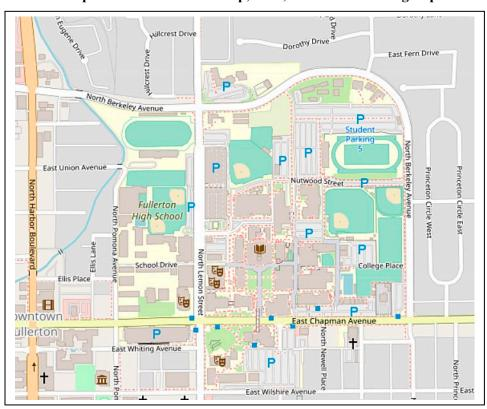
Orange County, CA
County and State

75 of 82:	Interior of the first floor of the College Center Building; camera facing northeast
76 of 82:	Hallway on the second floor of the College Center Building; camera facing east
77 of 82:	West elevation of the South Science Building; camera facing east
78 of 82:	Lecture room on the first floor of the South Science Building; camera facing south
79 of 82:	Classroom on the first floor of the South Science Building; camera facing northeas
80 of 82:	Hallway on the first floor of the South Science Building; camera facing east
81 of 82:	West elevation of the Applied Arts/Humanities Building; camera facing northeast
82 of 82:	South elevation of the Applied Arts/Humanities Building; camera facing northwest

Location Map 1: U.S.G.S La Habra Quadrangle Map, revised 1981



Location Map 2: Fullerton Street Map, 2020, Fullerton Planning Department



Name of Property

Orange County, CA
County and State

Location Map 3: Annotated Aerial Photo of the campus of Fullerton College (partial); Fullerton College Historic District delineated with red lines

Source: Google Maps, 2020, annotated by Bob Linnell

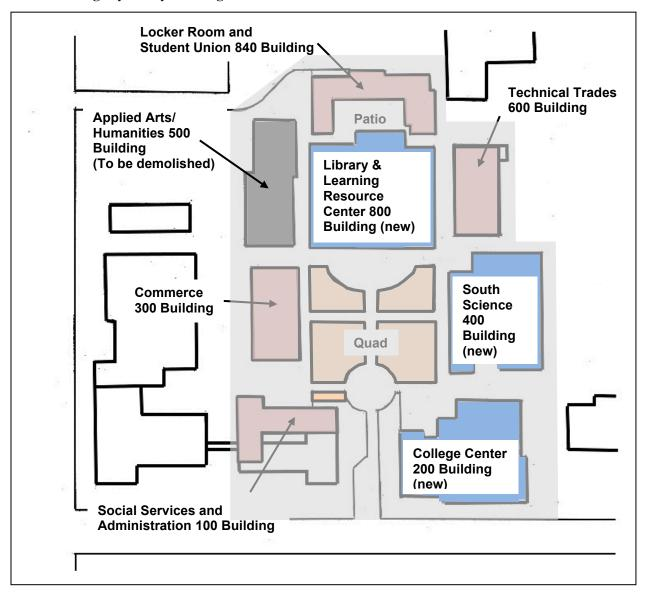




Name of Property

Orange County, CA
County and State

Location Map 4: Drawing of the partial campus of Fullerton College showing Historic District and buildings by Harry K. Vaughn in a tan color



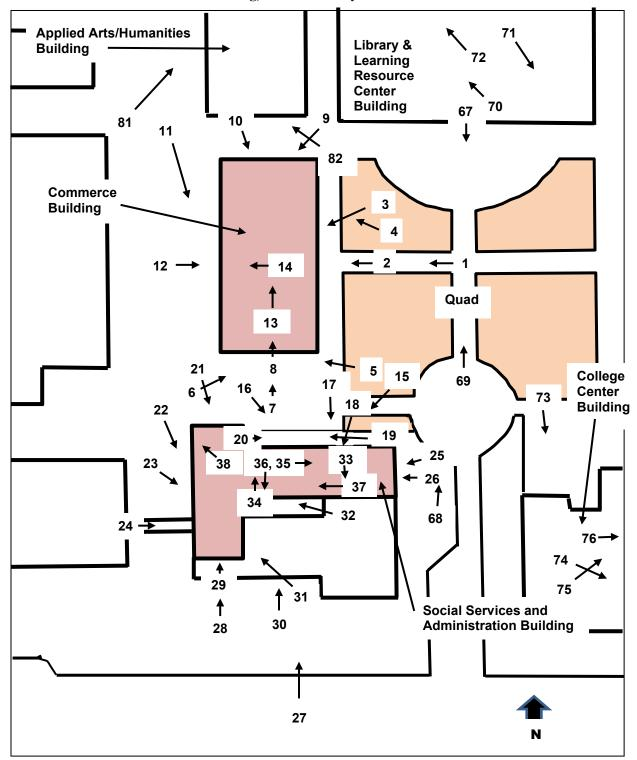




Name of Property

Orange County, CA
County and State

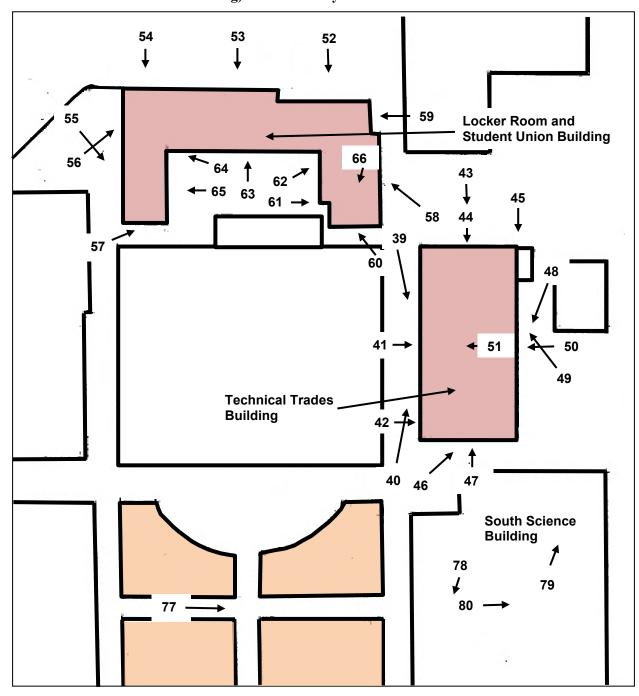
Sketch Map (a partial area of the district showing the Commerce Building and the Social Services and Administration Building) and Photo Key



Name of Property

Orange County, CA
County and State

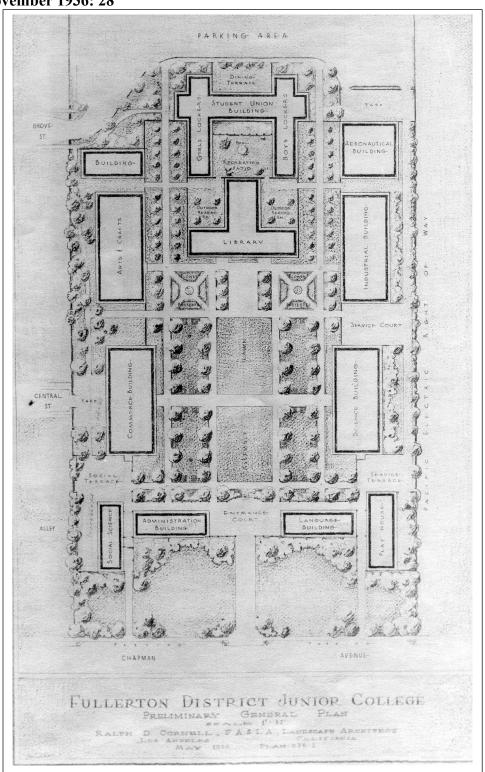
Sketch Map (a partial area of the district showing the Technical Trades Building and the Locker Room and Student Union Building) and Photo Key





Orange County, CA
County and State

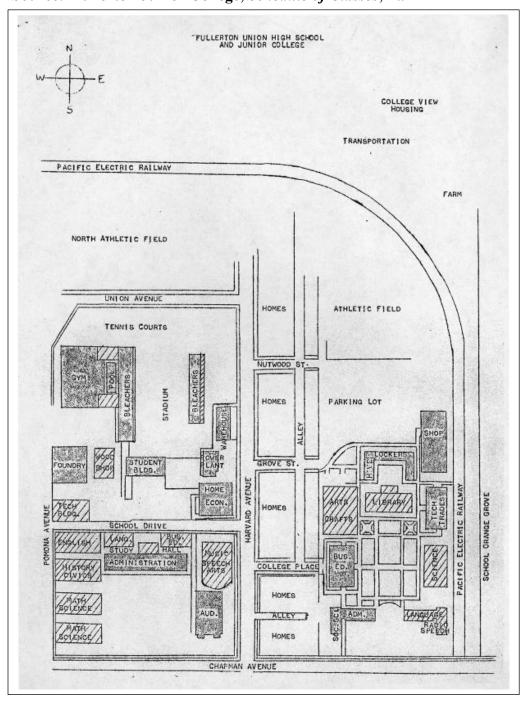
Figure 1: Initial Master Plan for Fullerton College by Ralph D. Cornell Source: "Fullerton District Junior College," *California Arts & Architecture* November 1936: 28



Orange County, CA
County and State

Name of Property

Figure 2: Master Plan as envisioned in 1942 Source: Fullerton Junior College, *Schedule of Classes*, Fall



Key: Completed building

Still planned

Figure 3: Commerce/Business Education (300) Building, 1936, shortly after completion Looking northwest to the partial east elevation of the building





Figure 4: Commerce/Business Education (300) Building, 1936, shortly after completion Looking northwest to the south and east elevations of the building Source: Fullerton Public Library, Local History Room; photographer: Earl S. Dysinger



Name of Property

Orange County, CA
County and State

Figure 5: Commerce/Business Education (300) Building, 1936, shortly after completion Looking northeast to the south and west elevations of the building

Source: Fullerton Public Library, Local History Room; photographer: Earl S. Dysinger



Figure 6: Fullerton Student Bank, 1937 Source: Fullerton College Library Archives



Orange County, CA
County and State

Name of Property

Figures 7: Administration and Social Science (100) Building, 1938, shortly after completion Looking northwest to the south and east elevations of the building

Source: Fullerton Public Library, Local History Room; photographer: Earl S. Dysinger



Figure 8: Administration and Social Science (100) Building, 1938, shortly after completion Looking north to the main entrance of the building

Source: Fullerton Public Library, Local History Room; photographer: Earl S. Dysinger



County and State

Figure 9: Entrance to Administration and Social Science (100) Building on East Chapman Avenue, 1954 Looking north from Chapman Avenue to building's main entrance **Source: Fullerton College Library Archives**




Figure 10: Technical Trades (600) Building, 1938 Looking east to the front (west) elevation of building Source: Fullerton College Library Archives; photographer: Earl S. Dysinger



Name of Property

Orange County, CA
County and State

Figure 11: Locker Room completed, 1940 Looking southeast to north elevation of building Source: *Fullerton J C Weekly Torch*, October 18, 1940





Figure 12: Student Union Building, 1959 Looking northeast, to the rear (east) elevation of building Source: Fullerton College Library Archives



Name of Property County and State

Figure 13: "The Hive" under construction, 1941 Looking south to the north elevation of building Source: Fullerton College Library Archives




Figure 14: Patio, ca. 1940 Looking west from top of Student Union building Source: Fullerton College Library Archives



Figure 15: Patio, 1948; gathering of World War II veterans Looking north from the southern portion of patio; Locker Room in rear Source: Fullerton College Library Archives



Figure 16: Patio, 1960 Looking north from the southern portion of the Patio Source: Fullerton College Library Archives



Figure 17: Concrete steps leading to Quad, 1966; Administration and Social Science (100) Building on left Looking northwest toward Quad




Figure 18: Quad, 1959; Commerce/Business Education (100) Building on left and Student Union (1957) to the rear Looking northwest

Source: Fullerton Public Library, Local History Room



Figure 19: Quad, ca 1960s; Student Union (1957) and Technical Trades (600) Building (1938), partially hidden by trees, to the rear **Looking northeast**

Source: Fullerton Public Library, Local History Room



Figure 20: Quad, 1966. Student Union (1957) to the rear, later demolished and replaced with new Library and Learning Resource Center (2006) Looking north to Student Union building Source: Fullerton College Library Archives





Figure 21: Service Tunnels, 1941 Source: Fullerton Public Library, Local History Room


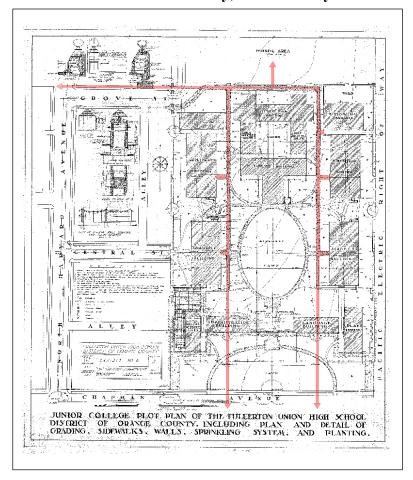


Figure 22: Map of utilities tunnel system at Fullerton College Source: Fullerton Public Library, Local History Room



Orange County, CA
County and State

Name of Property

Figure 23: Aerial photo of Fullerton College campus, 1950 T-shacks of Commerce/Business Education (100) Building; five buildings moved to the campus in 1946, shown with light blue tint. Looking northeast

Source: Fullerton Public Library, Local History Room




Figure 24: Fullerton College from East Chapman Avenue, early 1940s; looking northeast

Source: Fullerton Public Library, Local History Room



Figure 25: Harry K. Vaughn, 1908 Source: San Diego Union and Daily Bee, September 13, 1908




Figure 26: Harry K. Vaughn, ca. 1935 Source: Fullerton Public Library, Local History Room photograph most likely taken by Helen Allingham, Vaughn's wife






Figure 27: Maude, Ralph, and Rosita Cornell, 1933 Source: UCLA Library, Special Collections, Charles E. Young Research Library



Orange County, CA
County and State

Figure 28: John Luther Davies, ca. 1933 Source: Lisa F. Taft, "Searching for D. & M. Tile," *Tile Heritage: A Review of American Tile History* vol. 5, no. 2 (Winter 1998-1999): 24



Name of Property

Orange County, CA
County and State

Photo 1: East elevation of the Commerce Building; camera facing west





Photo 2: Portal façade on east side of the Commerce Building; camera facing west



Name of Property

Orange County, CA
County and State

Photo 3: Close-up of eight-sided cupola at ridgeline of the Commerce Building's roof; camera facing west



Photo 4: Partial east elevation of the Commerce Building at northern end; camera facing west



Photo 5: Staircase at south end of the Commerce Building; camera facing northwest



Photo 6: South elevation of the Commerce Building; camera facing northeast



Photo 7: Entry on south side of the Commerce Building; camera facing north Close-up of decorative tile that surrounds the entrance





Photo 8: Second-story entry doors on the south side of the Commerce Building; camera facing north



Name of Property

Orange County, CA
County and State

Photo 9: Partial north elevation of the Commerce Building, eastern portion; camera facing south



Photo 10: Partial north elevation of the Commerce Building, western portion; camera facing south




Photo 11: West elevation of the Commerce Building; camera facing southeast




Photo 12: Portal façade on west side of the Commerce Building, camera facing east



Photo 13: Interior north-south hallway of the Commerce Building; camera facing north



Photo 14: Inlay bas relief tile on interior west wall above staircase of the Commerce Building; camera facing west



Name of Property

Orange County, CA
County and State

Photo 15: Partial north elevation of the Administration Building, eastern portion; camera facing southwest



Photo 16: Partial north elevation of the Administration Building, central portion; camera facing southeast



Name of Property

Orange County, CA
County and State

Photo 17: Portal façade on the north side of the Administration Building; camera facing south



Photo 18: Close-up of four-sided cupola at ridgeline of the Administration Building's roof; camera facing southwest



Photo 19: Hardscape features on the north side of the Administration Building; camera facing west



Photo 20: Stairway to second story on the north side of the Administration Building; camera facing east




Photo 21: Partial north elevation of the Administration Building, western portion; camera facing south



Photo 22: West elevation of the Administration Building; camera facing southeast



Photo 23: Partial west elevation of the Administration Building, central portion; camera facing east



Photo 24: Partial west elevation of the Administration Building, second-story entrance at connecting bridge; camera facing east



Photo 25: East elevation of the Administration Building; camera facing west




Photo 26: Close-up of the entrance on east wall of the Administration Building; camera facing west



Photo 27: South elevation of the Administration Building; camera facing north



Photo 28: Partial south elevation of the Administration Building, western portion; camera facing north



Photo 29: Close-up of western portion of the Administration Building; camera facing north



Photo 30: Partial south elevation of the Administration Building, middle portion, showing later additions in front of original building; camera facing north



Photo 31: Close-up of upper tower element of the Administration Building; camera facing northwest



Photo 32: Partial south elevation of the Administration Building, middle portion, showing original façade that is hidden by later additions; camera facing northwest from inside building



Photo 33: Original tile floor at the main entry of the Administration Building; camera facing south




Photo 34: North-south hallway on the first floor of the Administration Building; camera facing north



Photo 35: Original water fountain in north-south hallway of the Administration Building; camera facing east



Photo 36: Original ceiling detail in the north-south hallway of the Administration Building; camera facing upward and south



County and State

Photo 37: Second-story interior hallway along the south side of the Administration Building; camera facing west



Photo 38: Typical classroom on the second story of the Administration Building; camera facing northwest



Photo 39: West elevation of the Technical Trades Building; camera facing southeast



Photo 40: West elevation of the Technical Trades Building; camera facing northeast



Name of Property

Orange County, CA

County and State

Photo 41: Portal façade on the west side of the Technical Trades Building; camera facing east




Photo 42: Close-up of window element on the west side of the Technical Trades Building, at the south end; camera facing east




Name of Property

Photo 43: North elevation of the Technical Trades Building; camera facing south



Photo 44: Partial north elevation of the Technical Trades Building, close-up of entrance; camera facing south



Orange County, CA
County and State

Photo 45: Partial north elevation of the Technical Trades Building, east end, showing the later one-story brick addition; camera facing south




Photo 46: South elevation of the Technical Trades Building; camera facing northeast



Name of Property

Orange County, CA
County and State

Photo 47: Partial south elevation of the Technical Trades Building, close-up of entrance; camera facing north

Close-up of the decorative tile that surrounds the entrance





Photo 48: Partial east elevation of the Technical Trades Building; camera facing southwest



Name of Property

Photo 49: Partial east elevation of the Technical Trades Building; camera facing northwest




Photo 50: Portal façade on the east side of the Technical Trades Building; camera facing west



Photo 51: Interior hallway of the Technical Trades Building; camera facing west




Photo 52: Partial north elevation of the Locker Room and Student Union Building, eastern portion; camera facing south



Photo 53: Partial north elevation of the Locker Room and Student Union Building, central portion; camera facing south



Photo 54: Partial north elevation of the Locker Room and Student Union Building, western portion; camera facing south



Name of Property

Photo 55: Partial west elevation of the Locker Room and Student Union Building, southern portion; camera facing southeast



Photo 56: Partial west elevation of the Locker Room and Student Union Building, northern portion; camera facing northeast



Photo 57: Partial south elevation of the Locker Room and Student Union Building, western portion; camera facing northeast



Photo 58: Partial east elevation of the Locker Room and Student Union Building, southern portion; camera facing northwest



Photo 59: Partial east elevation of the Locker Room and Student Union Building, northern portion; camera facing northwest



Photo 60: Partial south elevation of the Locker Room and Student Union Building, eastern portion; camera facing northwest



Photo 61: East side of outdoor Patio area of the Locker Room and Student Union Building; camera facing east



Photo 62: Northeast side of outdoor Patio area of the Locker Room and Student Union Building; camera facing northeast



Photo 63: North side of the outdoor Patio area of the Locker Room and Student Union Building; camera facing north




Photo 64: North side of the outdoor Patio area of the Locker Room and Student Union Building, closeup of canopy with concrete columns; camera facing northwest



Name of Property

Photo 65: West side of the outdoor Patio area of the Locker Room and Student Union Building, showing later modifications and additions to this side of the building; camera facing west



Photo 66: Mailboxes in the Mail Room of the Locker Room and Student Union Building; camera facing south



Photo 67: Fullerton College Quad; camera facing south from second floor of the Library and Learning Resource Center Building



Photo 68: Fullerton College Quad; camera facing north from bridge structure




Photo 69: South elevation of Library and Learning Resource Center Building; camera facing north




Photo 70: Staircase to the second floor of the Library and Learning Resource Center Building; camera facing north



Photo 71: First floor reference area of the Library and Learning Resource Center Building; camera facing northeast




Photo 72: Second floor study table area of the Library and Learning Resource Center Building; camera facing southeast



Photo 73: Partial north elevation of the College Center Building; camera facing south



Photo 74: Interior of the first floor of the College Center Building; camera facing southeast



Name of Property

Photo 75: Interior of the first floor of the College Center Building; camera facing northeast

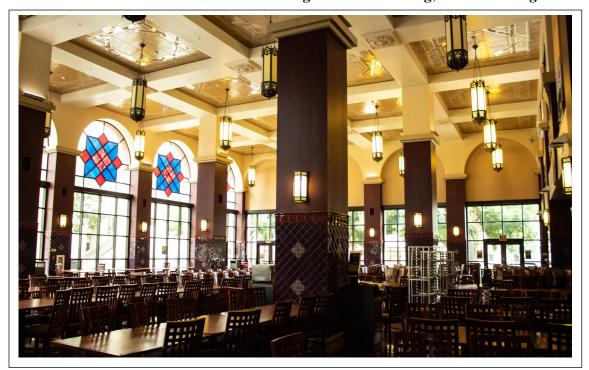


Photo 76: Hallway on the second floor of the College Center Building; camera facing east



Photo 77: West elevation of the South Science Building; camera facing east





Photo 78: Lecture room on the first floor in the South Science Building; camera facing south



Name of Property

Photo 79: Classroom on the first floor of the South Sciences Building; camera facing northeast




Photo 80: Hallway on first floor of the South Sciences Building; camera facing east




Photo 81: West elevation of the Applied Arts/Humanities Building; camera facing northeast



Photo 82: South elevation of the Applied Arts/Humanities Building; camera facing northwest



United States Department of the Interior
National Park Service / National Register of Historic Places Registration Form
NPS Form 10-900
OMB Control No. 1024-0018

Fullerton College Historic District	Orange County, CA
Name of Property	County and State

Paperwork Reduction Act Statement: This information is being collected for nominations to the National Register of Historic Places to nominate properties for listing or determine eligibility for listing, to list properties, and to amend existing listings. Response to this request is required to obtain a benefit in accordance with the National Historic Preservation Act, as amended (16 U.S.C.460 et seq.). We may not conduct or sponsor and you are not required to respond to a collection of information unless it displays a currently valid OMB control number.

Estimated Burden Statement: Public reporting burden for each response using this form is estimated to be between the Tier 1 and Tier 4 levels with the estimate of the time for each tier as follows:

Tier 1 - 60-100 hours Tier 2 - 120 hours Tier 3 - 230 hours Tier 4 - 280 hours

The above estimates include time for reviewing instructions, gathering and maintaining data, and preparing and transmitting nominations. Send comments regarding these estimates or any other aspect of the requirement(s) to the Service Information Collection Clearance Officer, National Park Service, 1201 Oakridge Drive Fort Collins, CO 80525.